Research Article



Earliest Ancient Maya salt production in southern Belize: excavations at Jay-yi Nah

Heather McKillop^{1,*} ^(D) & E. Cory Sills²

¹ Department of Geography & Anthropology, Louisiana State University, Baton Rouge, USA

² Department of Social Sciences, The University of Texas at Tyler, USA

* Authors for correspondence 🗷 hmckill@lsu.edu & esills@uttyler.edu



Salt works along the Yucatan coasts of Mexico and Belize provide a record of salt production for inland trade during the height of Late Classic Maya civilisation (AD 550–800). At the Paynes Creek Salt Works in Belize, production focused on the creation of salt cakes by boiling brine in pots supported over fires in dedicated salt kitchens. Underwater excavations at the Early Classic (AD 250–550) site of Jay-yi Nah now indicate there was a longer and evolving tradition of salt making in the area, one that initially employed large, incurved bowls to meet local or down-the-line trade needs before inland demand for salt soared.

Keywords: Central America, Early Classic period, underwater archaeology, craft production, wooden architecture, submerged sites

Introduction

The search for salt, a basic biological necessity, became a fundamental companion to the consumption of carbohydrate-rich diets with the rise of agriculture and diverse civilisations worldwide. Hunter-gatherers may obtain sufficient dietary salt from game but agricultural and urban populations require supplementary salt, which may be obtained through mining or via the solar evaporation or boiling of brine from salt springs and salt-enriched seawater. Understanding the technology used to increase the availability of this restricted resource provides insights into the (pre)historic production and distribution of salt. The evaporation of brine in pots over fires was a common method of salt production worldwide that also created abundant 'briquetage'—broken salt-making pottery—that can, in turn, track the scale of salt

Received: 29 October 2023; Revised: 22 March 2024; Accepted: 8 May 2024

[©] The Author(s), 2024. Published by Cambridge University Press on behalf of Antiquity Publications Ltd. This is an Open Access article, distributed under the terms of the Creative Commons Attribution licence (https://creativecommons.org/licenses/by/4.0/), which permits unrestricted re-use, distribution, and reproduction in any medium, provided the original work is properly cited.

production from family use to household surplus to industrial manufacturing (McKillop & Sills 2022). Salt-making pots were supported over the fire by a clay pedestal in parts of Vietnam, Europe and Africa (Li & von Falkenhausen 2010; McKillop 2019: 30–36). The loose salt was sometimes further heated to make hardened salt for storage or trade, either in the same pots—as on Bohol Island in the Philippines (Yankowski 2010)—or in different containers. At Sacapulas in the Guatemalan highlands, brine-boiling bowls were turned over on a griddle to harden the salt before the pots were broken to remove the salt cakes (Reina & Monaghan 1981). Some ancient civilisations controlled the production and distribution of salt by assigning administrators at salt works or by levying a salt tax, as in ancient China (Adshead 1992) where brine was transported hundreds of kilometres in raised bamboo pipes to boiling stations on the Yangzi River (Li & Falkenhausen 2006). The trade, but not the production, of salt was state-controlled in the Roman Empire (Saile 2015: 202–4) and the Inca state-maintained salt warehouses and kept quipus records of the volumes stored (DeLeonardis 2011).

In Central America, the diet of the Maya civilisation focused primarily on corn, beans, squash and other salt-deficient plant foods, and individual diets were supplemented with manufactured salt. Fieldwork at the Paynes Creek Salt Works in southern Belize indicates that coastal Maya households produced surplus salt in the Classic period (AD 250–900), constructing dedicated salt kitchens and separate residences such as at Ta'ab Nuk Na (Figure 1; McKillop & Sills 2022). Here, we report on excavations at the nearby site of Jay-yi Nah (Figure 2), which has a pole and thatch salt kitchen but no residence, and where briquetage consists of large, incurved bowls rather than the jars and pots supported by clay cylinders typical of other local salt works. Radiocarbon dating of a building post at Jay-yi Nah pushes back the earliest date for salt making at the Paynes Creek Salt Works, demonstrating a difference in the technology and organisation of early salt production and expanding the narrative around the origins of the salt industry in southern Belize.

Ancient Maya salt production

Estimates of population size and salt production yields at coastal and inland salt works during the height of the Late Classic period (AD 550–800) support a model of the regional production and distribution of salt from coastal or inland salt works (McKillop 2019). The arid landscape of the Yucatan Peninsula provides an ideal setting for solar evaporation. In contrast, rainier conditions further south in Belize and along the Pacific coast of Guatemala favour the brine boiling method, in which pots of brine are supported (typically by stones or clay cylinders) over a fire to force evaporation of the water and crystallisation of the salt. In historic times, brine boiling was used at salt springs in the Maya highlands of Guatemala and Mexico, such as Sacapulas where salinity was further increased by pouring salty water over salty soil before the enriched brine was boiled in pots over fires in dedicated family salt kitchens (Reina & Monaghan 1981; Andrews 1983). The Maya highland salt works at Salinas de los Nueve Cerros provided salt to inland cities in the central Maya lowlands during the Preclassic and Classic periods (Woodfill *et al.* 2015).

Most of the salt works along the coast of Belize date to the Late Classic period, corresponding with a time of population growth in the southern Maya lowlands (Figure 1). These

[©] The Author(s), 2024. Published by Cambridge University Press on behalf of Antiquity Publications Ltd

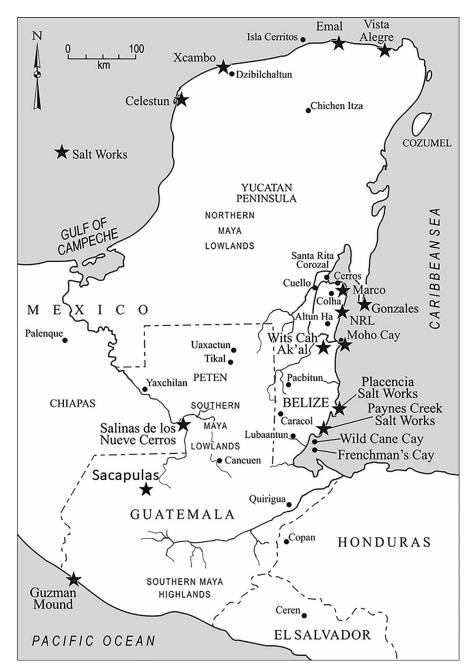


Figure 1. Map of the Maya area showing the locations of salt works and other Maya sites mentioned in the article (figure by H. McKillop).

include salt works at Northern River Lagoon (Masson & Mock 2004), Wits Cah Ak'al (Murata 2015), Marco Gonzalez and other sites on Ambergris Cay (Graham *et al.* 2017; Simmons *et al.* 2018), Moho Cay (McKillop 2004), Colson Point (Graham 1989, 1994),

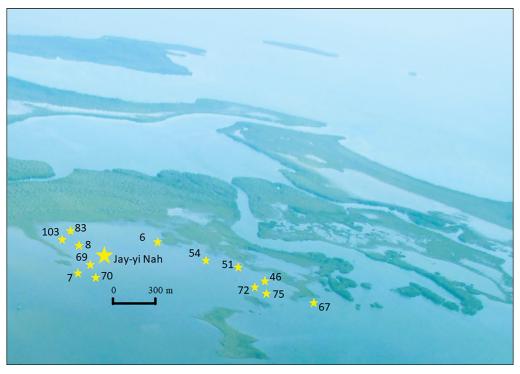


Figure 2. Aerial view of the Western Lagoon and West Point areas of Punta Ycacos Lagoon, showing the location of Jay-yi Nah (Site 71), Ta'ab Nuk Na (Site 7), Eleanor Betty (Site 67) and selected other sites at the Paynes Creek Salt Works. Ek Way Nal (Site 60) is located in another arm of the lagoon to the north-west (figure by H. McKillop).

Placencia Lagoon (MacKinnon & Kepecs 1989; Graham 1994: fig. 5.36 n–u; Sills 2016) and the Paynes Creek Salt Works. Large-scale salt production seems to have ended by the Terminal Classic period (AD 800–900), and perhaps earlier at Marco Gonzalez (Simmons & Graham 2017), when much of the southern Maya lowlands was abandoned and there is a marked increase in circum-peninsular trade, including exotics wares such as Fine Orange, Plumbate, Yucatan slate and other pottery evident from Marco Gonzalez and Wild Cane Cay in particular (Graham *et al.* 2017; McKillop 2024).

At some salt works, fire-hardened salt cakes were transported inside the pots in which they were produced, such as on Bohol Island in the Philippines (Yankowski 2010). This process results in an absence of briquetage at the production site. At other sites, instead of making hardened salt cakes, loose salt was traded in baskets or large jars. For example, a 'salt person' with a large pot may be identified in a mural depicting a marketplace at Late Classic Calakmul (Martin 2012: fig. 19). At the Paynes Creek Salt Works, 89–98 per cent of the pottery excavated from the salt kitchens is briquetage, indicating that salt was removed from the pots prior to transport (McKillop 2019: tab. 6.1). Abundant, standardised jars and bowls also support a model of salt cake production rather than the transportation of loose salt (McKillop 2021).

The remarkable preservation of wooden building posts in red mangrove peat (*Rhizophora* mangle) at Jay-yi Nah and other Paynes Creek Salt Works sites has allowed radiocarbon

[©] The Author(s), 2024. Published by Cambridge University Press on behalf of Antiquity Publications Ltd

dating of the pole and thatch buildings associated with the briquetage. At Ta'ab Nuk Na, most of the 10 buildings were constructed in the Late Classic period (McKillop & Sills 2022). At Ek Way Nal, another large site with 10 pole-and-thatch buildings, most were constructed in the Terminal Classic period, with limited earlier construction at the end of the Late Classic (McKillop & Sills 2023). Although wooden buildings have not preserved at other salt works farther north along the coast of Belize, associated pottery dates most sites to the Late Classic period (MacKinnon & Kepecs 1989; Masson & Mock 2004; Murata 2015; Sills 2016; Graham *et al.* 2017; Simmons & Graham 2017).

The Paynes Creek Salt Works provide a model of indoor salt making using the brineboiling method that was likely widespread on the coasts of Belize and Guatemala. Numerous solid clay cylinder vessel supports are identified across the sites and are a typical find at other salt works in southern Belize, Moho Cay and Northern River Lagoon, though they are absent from Marco Gonzalez and the Colson Point sites. Salt pots vary in form but are typically smooth on the interior and rough on the exterior. At the Paynes Creek Salt Works, brine was boiled inside pole and thatch salt kitchens reminiscent of the historic salt works at Sacapulas. At Paynes Creek, each salt pot was raised above a fire by three clay cylinder vessel supports. At the top of each cylinder was a clay socket with a concave surface for the vessel to rest upon, and clay was added to the bottom of the cylinders to form a flat surface to rest on the ground (McKillop 1995: fig. 3.15). At Sacapulas, rocks were used to hold the pots above a fire on a raised hearth in the centre of the salt kitchen (Reina & Monaghan 1981). Broken pots and vessel supports are found alongside funnels used in the salinity enrichment process at the Paynes Creek Salt Works (McKillop 2019: fig. 3.4) and a canoe at the Eleanor Betty Site (Figure 2) that had been repurposed as a container for salty soil and raised on wooden stakes was discovered with a large clay funnel placed underneath it to collect enriched brine (McKillop et al. 2014). The discovery and excavation of thousands of incurved bowl sherds at Jay-yi Nah and the absence of vessel supports, funnels and other briquetage at this site is in stark contrast to the wider Paynes Creek model of salt production.

Discovery and excavation at Jay-yi Nah salt works

Jay-yi Nah was discovered during a systematic floatation survey (traversing back and forth on floatation devices) in Punta Ycacos lagoon in 2006, and building posts and pottery were mapped in 2008 during total station mapping of sites in the West Point area of the lagoon (McKillop 2019: fig. 4.15). The shallow underwater site is located west of a cluster of larger salt works, including Ta'ab Nuk Na (Figure 2; McKillop 2019: fig. 4.10). In 2023, we carried out a systematic floatation survey at Jay-yi Nah, traversing the site back and forth, shoulder to shoulder, on Research Flotation Devices and flagging wooden posts and distinctive artefacts that protruded above the sea floor. The water surface is approximately 0.3m above the sea floor in the area of the site, with archaeological deposits to a depth of 0.3m below the sea floor, as determined by a shovel test. Two excavation units were placed in areas of high artefact density (Figure 3). Compass-orientated metal grid frames measuring $1 \times 1m$ were placed on the sea floor and held down with dive weights (Figure 4). All material from 0–0.1m depth was excavated using a trowel, placed in a large sack and water-screened through one-quarter-inch mesh in the sea (Figure 5).

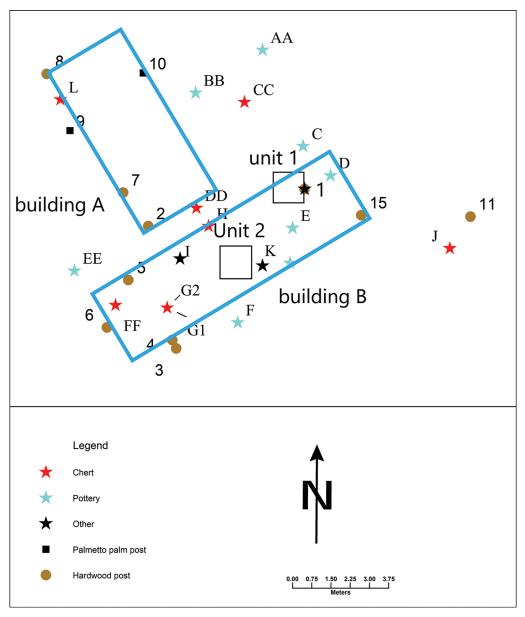


Figure 3. Site plan of Jay-yi Nah showing wooden building posts (with post number), associated pottery and chert (with artefact letter) on the sea floor, excavation units (black squares) and estimated building locations (blue rectangles) (figure by H. McKillop).

Excavated material consisted of pottery and charcoal, with chert found on the sea-floor survey. All pottery from the sea-floor survey and excavations was placed in containers of fresh water in the field. Drying of salt water-saturated pottery results in the surface movement of salt crystals that expand, cracking and exfoliating the surface of the pottery. Standard desalination practice was followed: pottery from the excavations, shovel test and sea-floor mapping



Figure 4. Metal $1 \times 1m$ excavation grid placed in areas with a high density of sea-floor pottery (photograph by E.C. Sills).

was placed in fresh water for two weeks, rinsed periodically with fresh water and then dried in the sun on tarps. The artefacts were photographed, drawn and measured, and a selection were 3D scanned. The tops of all wood posts were cut at the site and exported for radiocarbon dating and species identification.

Results

The distribution of 15 hardwood and two palmetto palm (*Acoelorrhaphe wrightii*) posts at Jay-yi Nah suggests two or more pole and thatch buildings were constructed at the site (Figure 3). The tops of the identified posts are level with or slightly protrude above the sea floor, raising the possibility that there are more posts to be discovered. Radiocarbon dating of hardwood post 1 provides an Early Classic period (AD 250–550) date of 1570±30 BP (Beta-670248, calibrated at 95.4% confidence to AD 424–564, following Reimer *et al.* 2020). This date extends the chronology of salt production at the Paynes Creek Salt Works back to the Early Classic period.

Pottery finds at Jay-yi Nah suggest that the salt production technology used at this early point differed from that of the Late Classic period elsewhere at the Paynes Creek Salt Works. Jay-yi Nah lacks the solid clay cylinder vessel supports and the associated clay bases and




Figure 5. Water screening at Jay-yi Nah beside excavation unit 2 (photograph by E.C. Sills).

sockets found at the other sites. The site also lacks brine boiling jars and basins (McKillop & Sills 2022, 2023). The recovery of wood charcoal and briquetage does, however, suggest that brine boiling was carried out at the site, despite the lack of burning on the pottery.

Briquetage and other pottery from Jay-yi Nah

The uniformity of large bowl sherds on the sea floor at Jay-yi Nah is evident from the systematic sea-floor survey and excavations. Twenty bowl and 11 jar sherds were flagged and collected from the sea floor (Figure 3). Eighteen of the bowl rims are incurved or round sided, with exterior folded rims and square or round lips (Figure 6). The vessel openings range from 0.32 to 0.5m or larger, and the vessels are smooth on the interior and rough on the exterior, with brush marks visible on the body. The sherds are thickest at the rim (83–143mm) and taper towards the base (33–73mm), with the latter measurement partly a function of the sherd size.

All jar sherds discovered during sea-floor survey were collected for further study. The sample consists of four high-necked jars and five short-necked jars, with outflared or outcurved rims that have double grooves and round lips (Figure 7). The surfaces are smooth on the interior and exterior. They are assigned to the Paynes Creek pottery type (McKillop 2002). The




Figure 6. Incurved wall bowls from the sea-floor survey. Exterior view (top), interior view (middle) and rim profiles (bottom) (figure by H. McKillop).

vessel openings range from 0.20–0.38m in diameter. There are two jar rims with direct rims, round lips, incurved necks and outcurved walls. These are pock marked on the interior and exterior and assigned to the Mangrove Unslipped type (McKillop 2002). One measurable rim is 0.2m in diameter.

In addition to the incurved bowls, two sherds were found on sea-floor survey with appliqué fillet decoration on the vessel shoulder (Figure 8). One sherd is smooth on the interior and exterior with two gouge-incised lines below the rim and an applique fillet on the vessel body (Figure 8a). The overall vessel shape is unclear but appears to have been slightly incurved. The second sherd (Figure 8c) with an appliqué fillet may be from a bowl or jar. A body sherd with a painted checkerboard pattern was also found during the sea-floor survey; it has been discoloured by the salt water and mangrove peat and the decoration is only apparent as different shades of grey.

The excavations yielded 2393 sherds, including 1160 (48%) from unit 1 and 1233 (52%) from unit 2 (Table 1). The excavated pottery from unit 1 includes 70 measurable bowl rims and 75 bowl rims too small to measure, 1006 bowl body sherds and three jar rims. There were 115 bowl rims (20 measurable) and 1104 bowl body sherds from unit 2, along with three jar rims and 11 jar body sherds. Bowls also predominate by weight, comprising 94 per cent of the pottery by weight in unit 1, which is

within the range of briquetage at other salt kitchens at the Paynes Creek Salt Works (89–98%; McKillop 2019: tab. 6.1).

The briquetage consists of large bowls with diameters of 0.32–0.5m or more and incurved walls. The underwater setting in mangrove peat means that there has been little post-depositional trampling, resulting in large sherds that preserve large portions of the vessel walls and up to 10 per cent of the vessel diameter. In addition to the briquetage, the pottery assemblage includes a small number of high or low-necked jar sherds with everted or out-flared rims and a single or double groove on the rim. Although the surface finish and original




Figure 7. Sherds from necked jars with everted or outflared grooved rims. Interior view (left), exterior view (right) and rim profiles (bottom right) (figure by H. McKillop).

colour are no longer apparent after immersion in the salt water and mangrove peat, the jars are smooth on the interior and exterior. The pottery assemblage is dominated by utilitarian wares and lacks the trade wares typical of the Late Classic sites elsewhere at the Paynes Creek Salt Works, such as Ta'ab Nuk Na. Household goods such as ocarinas (figurine whistles), spindle whorls, grinding stones, stone tools and pottery of diverse shapes and uses were also recovered from the later Paynes Creek site but not from Jay-yi Nah (McKillop & Sills 2022).

Early Classic midden deposits at Wild Cane Cay, an island trading port near the Paynes Creek Salt Works, yield incurved bowls and high-necked jars similar to the Jay-yi Nah sherds (McKillop 2005: fig. 4.7). Yet at Wild Cane Cay, the deposits also contained abundant fish bones (preserved in anaerobic deposits below the water table) and a variety of household

goods, suggesting that the midden did not arise from a dedicated salt kitchen. Similar pottery is reported in excavations at Ambergris Cay in the far north of Belize at Marco Gonzalez, a site that also lacks clay cylinder vessel supports (Aimers *et al.* 2016; Graham *et al.* 2017), as well as at the Colson Point sites (Graham 1994) and Indian Hill 2 at Placencia Lagoon (Graham 1994: fig. 5.36 n–u). Abundant "crudely made, roughly standardized vessels (Coconut




Figure 8. Non-briquetage pottery from sea-floor survey: a) incurved bowl rim with appliqué fillet and circumferential grooves (71-1/1-19); b) discoloured body sherd with painted checkerboard pattern (71 K); c) body sherd with appliqué fillet (71-1/1-20) (figure by H. McKillop).

| Unit | Vessel form | # items | % | Weight (g) | % |
|-------|---------------|---------|------|------------|-----|
| 1 | Bowl rim | 145 | 12.5 | 3804 | 54 |
| 1 | Bowl body | 1006 | 86.7 | 2880 | 40 |
| 1 | Jar rim | 9 | 0.8 | 270 | 6 |
| 1 | Total pottery | 1160 | 100 | 6954 | 100 |
| 2 | Bowl rim | 115 | 9.3 | 2427 | |
| 2 | Bowl body | 1104 | 89.5 | _ | |
| 2 | Jar rim | 3 | 0.2 | 76 | |
| 2 | Jar body | 11 | 0.9 | 181 | |
| 2 | Total pottery | 1233 | 100 | _ | |
| 1 & 2 | Total pottery | 2393 | | | |

Table 1. Counts and weights of briquetage from excavations (weights were not available for all unit 2 pottery).

Walk ware)" were placed over a fire to evaporate brine and make salt at Marco Gonzalez during the Late Classic period, first appearing sometime in the sixth century AD (Graham *et al.* 2017: 118). Bowls and jars resembling salt-making pottery from Jay-yi Nah are seen at the Colson Point sites, including jars with everted grooved rims (Graham 1994: figs. 5.12 & 5.13) and thin-walled Coconut Walk bowls with exterior folded lips (Graham 1994: figs. 5.5 & 5.8). Some grooved-rim jars occur at Placencia Lagoon (Graham 1994: fig. 3.34), including red-rimmed, striated jars common along the coast, referred to as Petroglyph red-rimmed or Puletan Red and Unslipped wares, which date to the Terminal Preclassic (AD 100–250) and Early Classic elsewhere (Graham 1994: figs. 5.15 & 5.16).

Chert objects

The absence of formal chert tools at Jay-yi Nah, in contrast to other sites at the Paynes Creek Salt Works (including other sites nearby at the West Point area) is unusual. Other salt works, including Ta'ab Nuk Na and Site 70 near Jay-yi Nah, exhibit a variety of formal tools made from high-quality chert derived from the northern Belize chert bearing zone and characteristic of the tool manufacturing site of Colha (McKillop & Aoyama 2018). These tools include unifacial stemmed points made from macroblades, thin bifacial points, chert adzes and chopper pounders. Informal, expedient tools at the Paynes Creek Salt Works were made from local chert that was generally of low quality. Finished Colha chert tools and blade blanks for further modification into bifaces or stemmed points are found at the coastal island site on Moho Cay in northern Belize (McKillop 2004) and at Marco Gonzalez on Ambergris Cay (Simmons *et al.* 2018). Finished formal tools on northern Belize chert have been recovered from Wild Cane Cay (McKillop 2005).

As with the pottery finds, the chert at Jay-yi Na is of local origin. Although chert was not recovered from the excavations, six chert flakes were flagged and mapped during systematic sea-floor survey (Figures 3 & 9). All but one small flake includes cortex from the original outer surface of a large cobble, indicating that these are fragments from initial flake



Figure 9. Chert from sea floor at Jay-yi Nah (Site 71: a) 71 C; b) 71 D; c) 71 F1; d) 71 F2; e) 71 G2; f) 71 G1; g) 71 H; h) 71 J; i) 71 L; j) refitting of flakes 71-G1, G2 and L (figure by H. McKillop).

production. The flakes were chipped from the same local chert cobble, using direct percussion, and attempts at refitting saw three flakes join (71 G1, 71 G2 and 71 L; Figure 9). Production of the flakes differs from the core-blade technology typical of formal tool production at Colha and other sites in the Maya lowlands.

Obsidian

Obsidian blades or fragments are not apparent at Jay-yi Nah but were previously recovered from sites in all five areas of the lagoon system (McKillop 2019: tab. 7.4). Obsidian was a common import from the Maya highland outcrops of El Chayal and Ixtepeque as early as the Middle Preclassic (600–300 BC) at Ich'ak'tun, through the Classic and Postclassic periods (AD 250–1500) at Wild Cane Cay and at other island and coastal sites in the Port Honduras (McKillop 2005; McKillop & Robertson 2019), so its absence at Jay-yi Na is notable.

Discussion

Jay-yi Nah is a single component site dating to the Early Classic period that focused on salt production for local use or perhaps local production for down-the-line trading. The site consists of one or more salt kitchens but lacks any artefactual evidence of habitation, indicating that the salt workers lived elsewhere. Such a setup could indicate surplus household production of salt, with locational separation of residences and kitchens. The site was abandoned before the Late Classic construction of new salt kitchens and residences less than 100m to the east in the West Point area at Ta'ab Nuk Na and other nearby sites (Figure 2). It is possible that rising sea levels flooded Early Classic salt kitchens along the shores of Punta Ycacos lagoon, forcing the salt workers to relocate their salt kitchens and homes farther from the shore (see McKillop 2019: fig. 4.15).

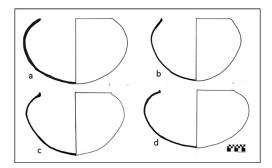


Figure 10. Reconstructed bowls based on rim sherds from Jay-yi Nah (Site 71). a) 71-1/1-1, b) 71-1/1-3; c) 71-1/1-4; d) 71-1/1-6 (see Figure 6 for photographs of sherds) (figure by H. McKillop).

Reconstruction sketches of the Jay-yi Nah incurved bowl rim sherds indicate that these containers have large vessel openings, averaging 0.42m in diameter. Of the 175 bowl rims that were drawn, many preserved substantial portions of the vessel wall. No bases were recovered, suggesting that these were rounded like the vessel walls. To aid in reconstruction, the curvature of the vessel wall was continued at the same angle to complete the shape (Figure 10). While the wall and base shapes may diverge somewhat from the reconstructions, the sherds all demonstrate similar curvature to

the reconstructed vessels, which reveal large containers with wide openings suitable for solar or fire evaporation. Since the excavated bowls were discovered alongside charcoal, an interpretation of use in brine boiling is suggested.

Technological changes in salt production reflect changes in the organisation of the production and distribution of salt at the Paynes Creek Salt Works. Early Classic production at Jay-vi Nah likely focused on local use or down-the-line trade. Demand for salt increased dramatically in the Late Classic period with the expansion of inland settlements, and the Late Classic salt works at Ta'ab Nuk Na focused on surplus household production of salt for regional trade to inland communities (McKillop 2019; McKillop & Sills 2022). Trade goods such as Belize Red serving bowls, Warrie Red 'unit-stamped' jars, obsidian, Colha chert and jadeite indicate Late Classic householders participated in marketplace trade to obtain these goods in exchange for the salt that they produced (McKillop 2019). Standardisation in the dimensions of the brine boiling pots that were used to create hardened salt cakes allowed the trading of predetermined salt quantities as a commodity or even a currency equivalency to obtain corn, pots and other goods at marketplaces (McKillop 2021). The discovery of fragments of clay ovens in building J at Ek Way Nal may reflect Late Classic attempts to intensify salt production; introduction of stoves for boiling brine in antiquity in China and France increased efficiency by reducing the loss of heat to the atmosphere (Olivier & Kovacik 2006; Li & Falkenhausen 2010).

At Zhongba, along the Yangzi River in China, the emphasis on large-scale salt production changed to producing salt to preserve fish (Flad 2011). Although fish and other bones rarely preserve in the acidic mangrove peat of the Paynes Creek Salt Works, use-wear analysis of the edges of chert stone tools indicates that most were used to process fish and/or meat (McKillop & Aoyama 2018). Production of salt for the preservation of fish and manufacture of fish oil increases storable and tradable food supplies, as documented across the Roman Empire, Thailand and the Philippines at various times in the past and continuing in Asia to the present (Curtis 1984; Yankowski 2010; Halliwell *et al.* 2016).

Radiocarbon dating a post from Jay-yi Nah indicates the pole and thatch building was constructed in the Early Classic period, making the site currently the earliest reported salt works in southern Belize. The lack of nearby residences, which feature at later sites in the

Paynes Creek Salt Works, raises the question of whether surplus household production of salt developed later, in the Late Classic period. At nearby Ta'ab Nuk Na, the diversity of pottery and stone household objects and the presence of a residence separate from the dedicated salt kitchens indicates that salt workers lived and worked at the salt works (McKillop & Sills 2022). It is probable that Jay-yi Nah served local coastal needs and was abandoned before the Late Classic population growth at nearby inland sites that drove the increased demand for salt.

Jay-yi Nah is further distinguished from later sites at the Paynes Creek Salt Works by its limited evidence for external contact, distinctive large bowls with incurved walls and lack of ceramic cylinder vessel supports, highlighting differences in salt production and trade. The obsidian, high-quality northern Belize chert, jadeite and other ground stones, and trade pottery apparent at other Paynes Creek sites are not found at Jay-yi Nah. Yet similarities in salt-making technology with sites on Wild Cane Cay opens the possibility for Early Classic contacts, and the demand for salt in Early Classic inland communities (such as Uxbenka in southern Belize) could have driven trade. Jay-yi Nah may have produced salt for down-the-line trade prior to the more organised marketplaces of the Late Classic documented by the presence of ocarinas and other trade goods at the salt works (McKillop 2019, 2021).

Conclusion

Sea-floor survey and excavations at Jay-yi Nah revealed the earliest evidence of ancient Maya salt production along the coast of southern Belize. Distinctive large bowls with incurved walls and necked jars with grooved lips were associated with an Early Classic pole and thatch salt kitchen, but the vessel supports and trade goods characteristic of later salt work sites were absent. These artefactual differences allow for a consideration of technological changes in coastal salt production and the widening of trade networks as inland demand for salt increased in the Late Classic period. Despite the challenges of archaeology in shallow underwater sites, research at Jay-yi Nah underscores the value of excavating in mangrove peat below the sea floor where preserved wooden architecture precisely dates and provides context to ancient practices of commodity production—in this case, salt.

Acknowledgements

We are grateful to the Belize Institute of Archaeology for granting permits, and to Cher Foster, Rachel Watson and John Young for field and lab assistance. We appreciate support from Louisiana State University and the University of Texas at Tyler.

Funding statement

The research was funded by the National Science Foundation (grant number 1826653).

References

| ADSHEAD, S.A.M. 1992. Salt and civilization. | implications for ancient Maya trade and |
|---|---|
| New York: St. Martin's Press. | interaction, in D.S. Walker (ed.) Perspectives on |
| Aimers, J., E. Haussner, D. Farthing & S. Murata. | the Ancient Maya of Chetumal Bay: 149–61. |
| 2016. An expedient pottery technology and its | Gainesville: University Press of Florida. |

ANDREWS, A.P. 1983. *Maya salt production and trade*. Tucson: University Press of Arizona.

- CURTIS, R.I. 1984. The salted fish industry of Pompeii. Archaeology 37: 58–59, 74–75.
- DELEONDARIS, L. 2011. Itinerant experts, alternative harvests: Kamajuq in the service of Qhapag and Crown. *Ethnohistory* 58: 445–89.

FLAD, R.K. 2011. Salt production and social hierarchy in ancient China. New York: Cambridge University Press.

- GRAHAM, E.A. 1989. Brief synthesis of coastal site data from Colson Point, Placencia, and Marco Gonzalez, Belize, in H.I. McKillop & P.F. Healy (ed.) *Coastal Maya trade* (Occasional Papers in Anthropology 8): 135–54. Peterborough: Trent University.
- 1994. The highlands of the lowlands: environment and archaeology in the Stann Creek District, Belize, Central America (Monographs in World Archaeology 19). Washington, D.C.: Prehistory.
- GRAHAM, E. *et al.* 2017. The Marco Gonzalez site, Ambergris Caye, Belize: assessing the impact of human activities by examining diachronic process at the local scale. *Quaternary International* 437: 115–42.

https://doi.org/10.1016/j.quaint.2015.08.079

- HALLIWELL, A., A. YANKOWSKI & N. CHANG.
 2016. Gendered labor in pottery and salt production in northeast Thailand, in S.E. Kelley & T. Ardren (ed.) *Gendered labor in specialized economies*: 117–57. Boulder: University Press of Colorado.
- LI, SHUICHENG & L. VON FALKENHAUSEN. 2006. Salt archaeology in China, vol. 1. Ancient salt production and landscape archaeology in the Upper Yangzi Basin: preliminary studies. Beijing: Science.
- 2010. Salt archaeology in China, vol. 2: global comparative perspectives. Beijing: Science.

MACKINNON, J.J. & S.M. KEPECS. 1989. Prehispanic saltmaking in Belize: new evidence. *American Antiquity* 54: 522–33. https://doi.org/10.2307/280780

MARTIN, S. 2012. Hieroglyphs from the painted pyramid: the epigraphy of Chiik Nahb structure sub 1-4, Calakmul, Mexico, in C. Golden,
S. Houston & J. Skidmore (ed.) *Maya archaeology* 2: 60–81. San Francisco (CA): Precolumbia Mesoweb.

MASSON, M.A. & S.B. MOCK. 2004. Ceramics and settlement patterns at Terminal Classic Lagoon sites in northeastern Belize, in A.A. Demarest, P.M. Rice & D.S. Rice (ed.) *The Terminal Classic in the Maya Lowlands: collapse, transition, and transformation:* 367–401. Boulder: University Press of Colorado.

- MCKILLOP, H. 1995. Underwater archaeology, salt production, and coastal Maya trade at Stingray Lagoon, Belize. *Latin American Antiquity* 6: 214–28. https://doi.org/10.2307/971673
- 2002. Salt: white gold of the Ancient Maya. Gainesville: University Press of Florida.
- 2004. The Classic Maya trading port of Moho Cay, in J.F. Garber (ed.) *The Ancient Maya of the Belize Valley*: 257–72. Gainesville: University Press of Florida.
- 2005. In search of Maya sea traders. College Station: Texas A&M University Press.
- 2019. Maya salt works. Gainesville: University Press of Florida.
- 2021. Salt as a commodity or money in the Classic Maya economy. *Journal of Anthropological Archaeology* 62. https://doi.org/10.1016/j.jaa.2021.101277
- 2024. The Ancient Maya of the Caribbean Coast: a view from Wild Cane Cay, Belize, in V. Lyell (ed.) *El Mar Caribe: the American Mediterranean*: 169–84. Denver: Denver Art Museum.
- MCKILLOP, H. & K. AOYAMA. 2018. Salt and marine products in the Classic Maya economy from use-wear study of stone tools. *Proceedings of the National Academy of Sciences USA* 115: 10948–52.

https://doi.org/10.1073/pnas.1803639115

- MCKILLOP, H. & R. ROBERTSON. 2019. Ich'ak'tun: an early shell midden on the south coast of Belize. *Research Reports in Belizean Archaeology* 16: 323–32.
- MCKILLOP, H. & E.C. SILLS. 2022. Late Classic Maya salt workers' residence identified underwater at Ta'ab Nuk Na, Belize. *Antiquity* 96: 1232–50. https://doi.org/10.15184/aqy.2022.106
- 2023. Briquetage and brine: living and working at the Classic Maya salt works of Ek Way Nal, Belize. Ancient Mesoamerica 34: 24–46. https://doi.org/10.1017/S0956536121000341
- MCKILLOP, H., E.C. SILLS & V. CELLUCI. 2014. The Ancient Maya canoe paddle and the canoe from Paynes Creek National Park, Belize. *Research Reports in Belizean Archaeology* 11: 297–306.
- MURATA, S. 2015. Maya salters, Maya potters: the archaeology of multicrafting on non-residential

[©] The Author(s), 2024. Published by Cambridge University Press on behalf of Antiquity Publications Ltd

mounds at Wits Cah Ak'al, Belize. Unpublished PhD dissertation, Boston University.

- OLIVIER, L. & J. KOVACIK. 2006. The "briquetage de la Seille": proto-industrial salt production in the European Iron Age. *Antiquity* 80: 558–66. https://doi.org/10.1017/S0003598X00094035
- REIMER, P. *et al.* 2020. The IntCal20 Northern Hemisphere radiocarbon age calibration curve (0–55 cal BP). *Radiocarbon* 62: 725–57. https://doi.org/10.1017/RDC.2020.41
- REINA, R. & R. MONAGHAN. 1981. The ways of the Maya: salt production in Sacapulas, Guatemala. *Expedition* 23: 13–33.
- SAILE, T. 2015. Competing on unequal terms: saltworks at the turn of the Christian era, in R. Brigand & O. Weller (ed.) Archaeology of salt: approaching the invisible past: 199–209. Leiden: Sidestone.
- SILLS, E.C. 2016. Re-evaluating the ancient Maya salt works at Placencia Lagoon, Belize. *Mexicon* 38(3): 69–74.
- SIMMONS, S. & E. GRAHAM. 2017. Maya coastal adaptations in Classic and Postclassic times on Ambergris Caye, Belize, in M. Patton &

J. Manion (ed.) *Trading spaces: the archaeology of interaction, migration, and exchange. Proceedings of the 46th Annual Chacmool Archaeology Conference:* 167–80. Calgary: Chacmool Archaeology Association.

- SIMMONS, S.E., T. MAYFIELD, J.J. AIMERS & W.J. STEMP. 2018. The Maya of Ambergris Caye and their neighbors. *Research Reports in Belizean Archaeology* 15: 329–39.
- WOODFILL, B.K.S., B.D. DILLON, M. WOLF, C. AVENDAÑO & R. CANTER. 2015.
 Salinas de los Nueve Cerros, Guatemala: a major economic center in the Southern Maya Lowlands. *Latin American Antiquity* 26: 162–79.

https://doi.org/10.7183/1045-6635.26.2.162

YANKOWSKI, A. 2010. Traditional technologies and ancient commodities: an ethnoarchaeological study of salt manufacturing and pottery production in Bohol, Central Philippines, in L. Shicheng & L. von Falkenhausen (ed.) Salt archaeology in China, vol. 2: global comparative perspectives: 161–81. Beijing: Science.