Research Article

Unravelling 6000 years of interplay among environmental changes, anthropogenic activities, and Vesuvius eruptions in the upper Sarno Plain (Campania, Italy)

Elda Russo Ermolli¹, Halinka Di Lorenzo², Nicoletta Santangelo¹, Antonio Santo³, Chiara Comegna¹, and Paola Petrosino¹

¹DISTAR, Università di Napoli Federico II, via Cinthia 21, 80126 Napoli, Italy; ²DSU, Università di Napoli Federico II, via Marina 33, 80133 Napoli, Italy and ³DICEA, Università di Napoli Federico II, via Claudio 21, 80125 Napoli, Italy

Abstract

Pollen analysis was carried out on the infilling succession of the Fossa San Vito sinkhole, at the NE foothills of the Sarno Plain (Italy). Four ¹⁴C dates and six tephra layers constrain the pollen sequence between ca. 6000 and 500 cal yr BP. A forested environment, with a few signs of human activities, characterizes the pre-protohistoric period (ca. 6000–2750 yr BP). Stability of the arboreal pollen grains to non-arboreal pollen grains (AP/NAP) curve is due to climate-related opposite oscillations of deciduous and evergreen forest. In this period, the pyroclastic products from Neapolitan volcanoes that reached the upper Sarno Plain seem to have affected neither vegetation nor human activities. In the archaic and classic periods (ca. 2750–1500 yr BP), intensive deforestation and increase in anthropogenic indicators indicate the occurrence of grazing and crop activities managed by the main urban centers located in the plain: Pompeii, Stabiae, and Nuceria. After the Pompeii eruption in CE 79, a rapid re-afforestation and decline in all anthropogenic indicators testify to the temporary abandonment of the area, linked to the disastrous demise of the main economic centers. The upper plain was repopulated and exploited in the Late Ancient and Middle Ages (ca. 1700–500 yr BP), as indicated by the increase in all crop and grazing indicators.

Keywords: Palynology, Tephrostratigraphy, Somma-Vesuvius, AP4 eruption, Pompeii eruption

Introduction

The plain of the Sarno River (Campania, Italy) is especially known for the presence of Pompeii, the world's most famous archaeological site of the Roman age. This town was completely buried by the Plinian eruption of the Somma-Vesuvius volcano in CE 79 (Sigurdsson et al., 1985), which also destroyed the towns of Herculaneum, Stabiae, and the houses and farms distributed throughout the territory directly affected by the volcanic products (Fig. 1). For this reason, starting from the first excavations of Pompeii and Herculaneum at the end of eighteenth century, scholars have focused their studies mainly on the buried cities and remains as well as on the coastal plain area, where most of these are found. Particular attention was devoted to the paleogeographical reconstruction of the coastal sector, which was deeply modified by the eruption (Cinque and Russo, 1986; Barra et al., 1989; Cinque, 1991; Pescatore et al., 1999). Indeed, the shoreline in CE 79 was located ~1 km inland with respect to the present position and was characterized by an articulated profile, with marshy areas and a lagoon. This is where the most recent research has focused, searching for the ancient port that has not yet been located (Nicosia et al., 2019; Amato et al.,

Corresponding author: Halinka Di Lorenzo; Email: halinka.dilorenzo@unina.it

Cite this article: Russo Ermolli E, Di Lorenzo H, Santangelo N, Santo A, Comegna C, Petrosino P (2024). Unravelling 6000 years of interplay among environmental changes, anthropogenic activities, and Vesuvius eruptions in the upper Sarno Plain (Campania, Italy). Quaternary Research 1–22. https://doi.org/10.1017/qua.2024.30

2021). The physiographic and environmental conditions of the entire plain just before CE 79 were reconstructed through inter-disciplinary research, with particular attention to the dynamics of rural settlements (Seiler et al., 2009, 2011; Vogel et al., 2012).

Investigations on more ancient periods were limited to the study of necropolises (Iron Age to Archaic Period) in the upper Sarno Plain (e.g., d'Ambrosio, 1988a; Longo, 2010a, b), until the discovery in 2000 of the Longola site, in the present Poggiomarino neighborhood (Cicirelli and Albore Livadie, 2011). This well-preserved perifluvial village, which developed along the Sarno River during a period of weaker volcanic activity, allowed a continuity in the use of the site. This discovery opened the way for new hypotheses about occupation of the plain during Protohistory and enhanced the research of other settlements through geoarchaeological investigations (Cicirelli and Di Maio, 2009).

Even though the most famous volcanic eruption of Somma–Vesuvius is that of CE 79, other explosive events affected the Sarno Plain over the last millennium. These explosive events are known as Mercato (8.9 ka; Santacroce et al., 2008), Avellino (3.87 ka; Passariello et al., 2009), AP1–6 (AP = Avellino–Pompeii; ca. 3.7 ka for AP1, doubtful age of 217 BCE for AP6; Rolandi et al., 1998; Andronico and Cioni, 2002; Santacroce et al., 2008), and Pollena (CE 472; Sulpizio et al., 2005). Pyroclastic fall deposits of the Agnano–Monte Spina eruption from Campi Flegrei (age between 4482 and 4625 cal yr BP; Smith et al., 2011) can also be found in the upper Sarno Plain with thicknesses of less than 10 cm (de Vita et al., 1999).

© The Author(s), 2024. Published by Cambridge University Press on behalf of Quaternary Research Center



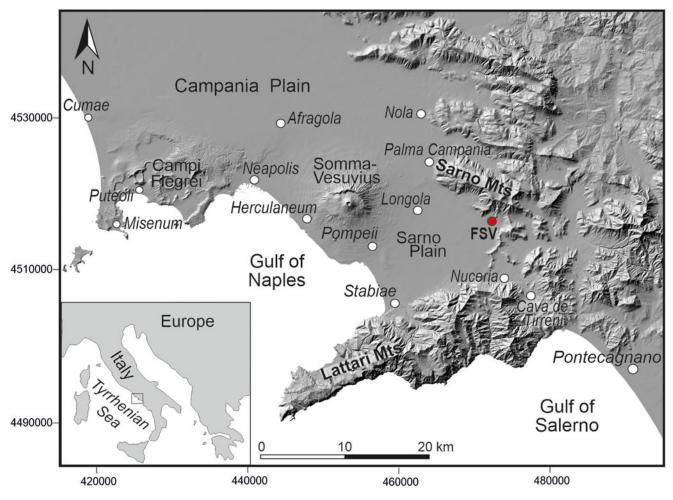


Figure 1. Geographical sketch of the study area with position of sites cited in the text. FSV = Fossa San Vito.

The most important and well-studied protohistoric eruption is the Avellino event that buried and preserved many Early Bronze Age settlements in Campania. Since discovery of the Palma Campania village (Fig. 1) in the 1970s (Albore Livadie and D'Amore, 1981), the disruptive effects of this eruption have been extensively studied at several sites, including Afragola and Nola (Fig. 1; Di Vito et al., 2009; Albore Livadie and Vecchio, 2020), which represent exceptional archives for reconstructing the eruption dynamics and effects. Comparative studies have hypothesized that the effects of the Somma-Vesuvius and Campi Flegrei eruptions have strongly influenced the growth and decline of many human settlements over the millennia (e.g., Nava et al., 2007; De Simone et al., 2011; Di Lorenzo et al., 2013; Di Vito and de Vita, 2013; Albore Livadie and Vecchio, 2020). To better decipher these dynamics, data on the paleolandscape and paleoenvironment are needed.

The available knowledge on the past environment of the Sarno Plain is based on limited pollen data from archaeological layers, mostly dated to CE 79, which shed some light on land use in urban and peri-urban contexts (Mariotti Lippi, 2000; Dimbleby and Grüger, 2002; Jashemski and Meyer, 2002; Mariotti Lippi and Bellini, 2006; Barone Lumaga et al., 2020). More recently, Vignola et al. (2022) provided a pollen sequence reconstructing the environmental conditions and the plant landscape of the Pompeii surroundings between 900–750 BCE and CE 79. Their

study revealed that this portion of the Sarno floodplain was a freshwater backswamp with patchy inundated and dry areas, characterized by a mosaic of vegetation types including Mediterranean coastal scrubland, hygrophilous plants, and mesophilous trees. Anthropogenic traits since pre-Roman times show the occurrence of pasturelands, cultivated fields, and olive groves.

The scarcity of data on the past environment and landscape of the Sarno Plain is related to the difficulty of finding sediments suitable for palynological analysis in an alluvial environment rich in repeated primary and secondary volcanic inputs (Di Vito et al., 2019a, 2024). Discovery in the inner sector of a thick lacustrine deposit, whose base is older than 5500 years (Santo et al., 2019), has provided an exceptional opportunity to study in detail the environmental evolution of this area over the past millennia. The presence of numerous Campi Flegrei and Somma-Vesuvius primary and reworked volcanic levels also provided the dual opportunity to refine the chronology of the fill and to study the effects of eruptions on vegetation and human activities. Reworked tephra can make chronostratigraphic reconstructions very difficult, but when the age and extent of reworking are accurately retraceable, as in the sequence here presented, the reworked materials derived from tephra may provide a viable secondary isochron (Lowe, 2011).

The aims of this work are thus: (1) build a vegetation record for the last six millennia in the upper Sarno Plain; (2) scan the sequence of landscape and land use changes by combining paleoenvironmental, chronological, and archaeological/historical data; and (3) highlight the direct and/or indirect effects of volcanic eruptions on the environment and human activities in the upper Sarno Plain.

The Study Site

Geological and geomorphological setting

The Sarno Plain (~15 km long and ~9 km wide) is a portion of the wider Campania Plain, a large peri-Tyrrhenian graben situated along the inner sector of the Southern Apennines (Fig. 1). During the Early and Middle Pleistocene, this area was affected by a strong tectonic subsidence and was filled by a sequence of marine and transitional deposits several hundred meters thick, resting on the buried Mesozoic–Cenozoic carbonate bedrock (Santangelo et al., 2017, and references therein). Volcanic products from Neapolitan volcanoes also accumulated in the last 100 ka, among which the Campanian Ignimbrite (CI, ca. 40 ka; Giaccio et al., 2017) represents the most important chronostratigraphic marker in the area.

The plain is limited by carbonate mountains, bounded by NW–SE and NE–SW trending fault scarps with regional significance. The transition between the plain and the mountain sectors is characterized by the presence of a wide piedmont area, consisting in several generations of entrenched and superimposed alluvial fans as well as volcaniclastic and debris slope deposits. The oldest generations are chronologically constrained to Late Pleistocene and Holocene, while the youngest are still active (Cinque et al., 1987; Valente et al., 2019).

The Fossa San Vito sinkhole

In the foothill alluvial belt of the Sarno Mountains, a wide sink-hole is present, named Fossa San Vito (FSV; Figs. 1 and 2a). Sinkholes are sub-circular closed depressions, with width and

depth ranging from a few to several hundred meters, originated by a collapse of the topographic surface induced by either natural causes or human activities, such as mining, quarrying and groundwater pumping (Vennari and Parise, 2022). Depending on the kind of materials involved in the collapse and on the main subsidence mechanism, several classifications have been proposed (e.g., Gutiérrez et al., 2014). In particular, Santo et al. (2019) have classified the FSV as a peculiar type of cover collapse sinkhole affecting alluvial and pyroclastic deposits resting on top of a deeply buried carbonate bedrock. Gutiérrez et al. (2014) also suggested that this kind of sinkhole is likely to occur immediately after strong earthquakes, as testified by case studies in Italy and in other parts of the world (Del Greco et al., 2004; Buchignani et al., 2008).

FSV has a typical sub-circular planar shape (200 m in diameter and an area of \sim 35,000 m²) and an asymmetric longitudinal profile (Fig. 2b), with a higher inner scarp towards the NNE (max height \sim 25 m) that decreases towards the SSW (\sim 15 m; Santo et al., 2019). The sinkhole inner scarps provide good exposures of the stratigraphic units involved in the collapse, including the CI and the pyroclastic and alluvial deposits resting on its top.

A detailed morphostratigraphic study carried out by Santo et al. (2019), supported by the analysis of ancient and newly drilled boreholes and ¹⁴C dating, allowed reconstruction of the sinkhole origin and evolution. The collapse intersected the upper portion of the piedmont stratigraphy, including the entire CI formation, involving a volume of materials of about 40,000 m³. It occurred abruptly, causing the formation of a cylinder-like depression, at least 50 meters deep, which was rapidly occupied by a lake.

The cross section in Figure 2b shows the subsurface stratigraphic setting of the FSV sinkhole. The top of the CI deepens towards the sinkhole center and is covered by a thinly layered succession of silts and clays alternating with coarser material, which testifies to the presence of a lake, whose depocenter can be located in the central-northern sector of the sink area. ¹⁴C dating of a piece of wood, found at the base of the infilling sequence, allowed the collapse to be dated to ca. 5500 cal. yr BP (Santo et al., 2019).

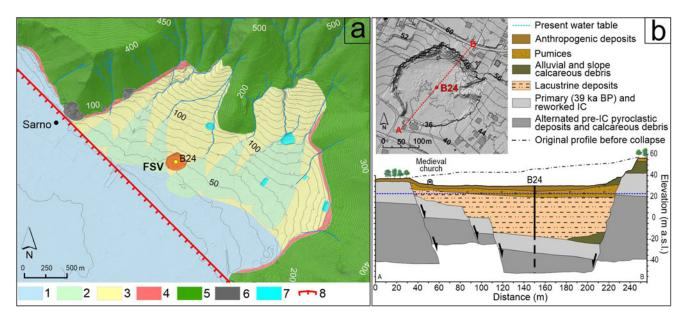


Figure 2. (a) Geomorphological sketch of the study area with position of Fossa San Vito (FSV) sinkhole and B24 core. 1 = Alluvial deposits (Holocene); 2 = active alluvial fan (Late Pleistocene–Holocene); 3 = entrenched alluvial fan (Middle–Late Pleistocene); 4 = debris slope deposits (Middle–Late Pleistocene); 5 = carbonate bedrock (Mesozoic); 6 = quarry; 7 = water flow tank; 8 = fault. (b) Cross section A–B of the FSV sinkhole showing the buried morphostratigraphical setting.

After that time, the lake was progressively filled by alluvial deposits coming from the upper part of the piedmont area and by pyroclastic fall deposits, both primary and reworked. The presence of a small medieval church (San Apollonia) located inside the sinkhole (Guarino and Nisio, 2010) testifies that in historical times the lake had already disappeared or was much reduced in extent.

Climate and vegetation

The climatic context of the study area is Mediterranean, with differences in rainfall and thermal conditions related to variations in altitude and slope exposure. The average annual rainfall is 1000–1100 mm in the low-elevation sectors and 1400–1500 mm in the summit sectors (Iovino and Menguzzato, 1991). Rainfall distribution presents a typical Mediterranean regime with about 70% of rainfall concentrated in the autumn–winter period. Thermal data indicate that the area lies between isotherm 17° (100 m asl) and 10° (1134 m asl), the average minimum temperatures of the coldest month are between 5.6°C and –2.4°C, and the average maximum temperatures of the warmest month are between 30.5°C and 24.5°C (Iovino and Menguzzato, 1991).

The distribution of vegetation is directly affected by anthropogenic action, which has changed the composition and structure of forests and caused, in some areas, even their disappearance or their replacement with species of agronomic interest (mainly hazelnut groves; Iovino, 2007).

Different thermopluviometric conditions allow the vegetation of the study area to be included in the Mediterranean sclerophyll and in the deciduous broadleaf belts. The former is currently characterized by degraded scrubland alternating with areas with olive, hazelnut, and chestnut groves, and holm oak (Quercus ilex) forests. The deciduous broadleaf belt is represented mostly by chestnut coppices and to a lesser extent by oak groves with a predominance of turkey oak (Q. cerris) and downy oak (Q. pubescens). Along with the oaks, there are other mesophilic and mesoxerophilic broadleaf trees including black hornbeam (Ostrya carpinifolia), opal maple (Acer opalus), and ash (Fraxinus ornus), to which Neapolitan alder (Alnus cordata) is added in the wetter areas. Such formations prevail from 600/700 m up to about 1000 m. On the other hand, in the hilly sector and warmer exposures below 700 meters, oak forests with the presence of hornbeam and ash prevail (Iovino, 2007).

Archaeological setting

The most ancient evidence of settlement in the upper Sarno Plain comes from the Foce locality, at the foot-slope of the Sarno Mountains (Fig. 3a). This site shows a continuity of living from the Middle and Final Neolithic (second half fourth millennium BCE) up to the Early Bronze Age (EBA; 2150–1850 BCE), when the village was abandoned before the Avellino eruption (Marzocchella, 1986, 1994; Marzocchella et al., 1999) whose products were found over traces of habitation huts (Palma Campania facies), animal shelters, and foodstuff. Pre-protohistoric sporadic materials were also recovered on the slopes of the Saretto hill (Marzocchella et al., 1999), near the Palazzo spring, and in San Giovanni (Fig. 3a; Marzocchella, 1986, 1994), where they have been chronologically placed in the Middle Bronze Age 3 (MBA3; Apennine facies: 1400–1300 BCE).

The most important site for the Protohistory of the plain is Longola, a fluvial village located in a meander of the Sarno River (Fig. 3a and b), ~8 km to the SW of the Sarno

Mountains. Here, the discovery of finds in polished stone suggested a widespread presence of Neolithic communities in the plain (Albore Livadie, 2011). Spare evidence of MBA3 is also present at Longola before a period of caesura after which the well-known Iron Age (950–725 BCE) settlement developed, up to the sixth century BCE. The Longola site and other finds located along the Sarno River have demonstrated that flat morphologies close to waterways represented a choice for settlement in the protohistoric period (Albore Livadie and Cicirelli, 2003; Guzzo, 2003; D'Angelo, 2004).

The archaeological importance of the territory is certainly linked to the extensive finds of necropolises from the Iron Age ("fossakulture"; ninth through eighth centuries BCE) and Orientalizing period (seventh century BCE), the most important of which are located in the present San Marzano, San Valentino Torio, and Striano neighborhoods (Fig. 3b; d'Ambrosio, 1988a, b, 1990, 1991, 1993, 1999, 2003, 2005; Rota, 1994; Greco and Mermati, 2006; d'Ambrosio et al., 2009; d'Agostino, 2010-2011; Longo, 2010a, b; Laudonia, 2019). During the middle eighth century BCE, contacts with the Greek colonies of Cumae and Pithecusa are evinced by the presence in these necropolises of rich funerary objects and imported materials (Rota, 1994; D'Anna et al., 2011). Between the end of seventh century BCE and the beginning of the sixth century BCE, an important cultural change led to the foundation of the main fortified centers of Pompeii, Stabiae, and Nuceria (Fig. 1; Guzzo, 2007). During the sixth century BCE, the necropolises were no longer in use, probably due to the abandonment of the small agricultural villages in favor of these new cities (Longo, 2010c).

After a century of presumed abandonment, it appears that the territory was resettled from the fourth century BCE, when Samnite tribes became integrated with the population of the cities. Samnite tombs with very rich outfits were found at San Valentino Torio and Sarno (Rota, 1994; Albore Livadie, 2011) testifying to a slow transformation process of the rural settlement in the Sarno River plain (Vogel et al., 2016a). The most recent tombs are placed chronologically between the end of the third century BCE and the beginning of the second century BCE (Rota, 1994).

From this period onwards, important public structures were built, including a Hellenistic–Roman theatre (Foce), which was damaged by the earthquake of CE 62 (de Spagnolis Conticello, 1994). This theatre was probably located close to an extra-urban sanctuary (fourth and second centuries BCE), as evinced by the recovery of a large amount of votive clay material (de Spagnolis Conticello, 1994).

Archaeological discoveries from the Roman period are abundant (Fig. 3c; de Spagnolis Conticello, 1994; Longo, 2010c). The most significant evidence is related to traces of the Serino aqueduct, built in the Julio-Claudian period (first century BCE through first century CE), which supplied water to Pompeii, Neapolis, Puteoli, and Misenum (De Feo and Napoli, 2007; Libertini et al., 2017; Filocamo et al., 2018, and references therein). The numerous remains of this famous aqueduct are located on the same axis of via Popilia, an important road that connected, among others, Nola and Nuceria (de Spagnolis Conticello, 1994). Some villae rusticae (farms) are scattered in the territory (de Spagnolis Conticello, 1994; Soricelli, 2002) as well as traces of the first agrarian subdivisions, which are dated to the first century BCE, after the social war that established the definitive dominance of Rome (Soricelli, 2002).

There is little evidence of occupation of the upper Sarno Plain after CE 79, whereas a clear resettlement occurs after the Late

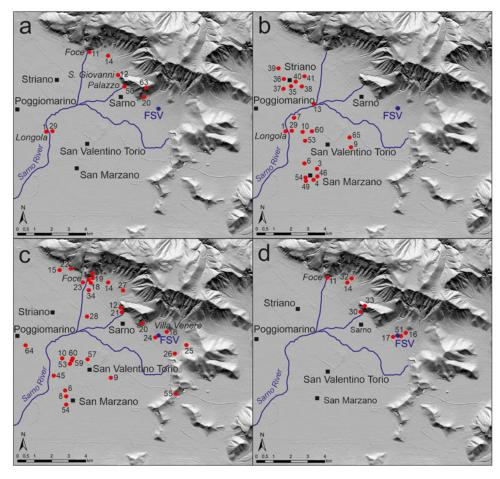


Figure 3. Distribution of the most important archaeological sites (red circles) in the upper Sarno valley. For details on the numbered sites, see Supplementary Material (Tab. 1SM). (a) Neolithic, Eneolithic, and Bronze Age; (b) Iron Age, Orientalizing, and Archaic periods; (c) Hellenistic and Roman periods; (d) Middle Age. FSV = Fossa San Vito sinkhole.

Ancient eruption of CE 472 (de Spagnolis Conticello, 1994). Archaeological evidence for the early Middle Age (570–1220 CE) is incomplete but balanced by written sources (Fig. 3d). Following the barbarian raids, local populations took refuge on the hillslopes, where the first settlement of Terravecchia was built. With the advent of the Lombards (sixth century CE) and the establishment of the Benevento duchy, Sarno became the seat of a gastaldate. The top of the hill was fortified, thus starting the history of the castle, whose importance grew between the Norman–Swabian and Aragonese periods (from eleventh century CE) and subsequently waned during the viceregal period (sixteenth century CE; Cordella, 1994).

Some local and Lombard early medieval tombs (Villa Venere–San Vito) were found near a main road suggesting that during the early Middle Age, people used to adapt previous structures to their needs and provided routine maintenance of public facilities (Iannelli, 1994). Other tombs were located near the San Vito church, sited in 1049, which probably represented a pole of aggregation for the rural population since the eighth century CE (Iannelli, 1994). The church is located outside the southern edge of the FSV sinkhole and incorporates spolia of a Roman column, suggesting the possibility that it was built on the remains of an ancient Roman temple. Inside the same sinkhole, the remains of the early medieval church of Santa Apollonia were discovered, with frescoes dating from the fifth to the ninth centuries CE (Guarino and Nisio, 2010).

From the ninth century and at least until the eleventh century, the Sarno territory was under the direct control of the Abbey of Cava de' Tirreni. Documents in the Codice Diplomatico Cavense (CDC, I, p. 12 [822 AD], p. 15 [827 AD], p. 49 [857 AD], p. 50 [857 AD], p. 53 [AD 857], p. 57 [859 AD], p. 84 [AD 889], p. 88 [AD 882], p. 148 [AD 928], p. 188 [AD 955]) state that the area was intensively cultivated with vineyards, orchards, cereals, legumes, oaks and chestnuts, while olive trees climbed near Villa Venere (Iannelli, 1994).

A document of 1066 (Bull granted in 1066 by Alfano I, Archbishop of Salerno, for the reorganization of the Sarnese diocese) attests that the major centers in the Sarno Plain at that time were Sarno, San Valentino (Balentinu), San Marzano, and Striano (Istricanum) and that a large forest, the Sylva Mala, occupied the area of the present-day settlement of Boscoreale (Savino, 2005). Several female monasteries developed in the fourteenth century CE, under the control of Robert d'Anjou and Sancia d'Aragon (Franco, 2016), in an area that must have been marshy in several places due to the frequent Sarno River floods.

During the Norman–Swabians, Angievin, and Aragonese domination (eleventh through fifteenth centuries CE), the Sarno Plain gained a strategic importance as a hinge between the "Terra di Lavoro", the Sorrento Coast, and the Salerno area (Vitolo, 2016). Finally, on the banks of the Sarno River, the so-called "Rotta di Sarno" was fought in 1460, between Angevin and Aragonese troops, which ended with the victory of the latter

(Savino, 2005; Cappelli, 2011). A reclamation of the Sarno area was undertaken in 1592 to improve the quality of the soil and obtain a wider stretch of land to be cultivated (Cappelli, 2011). Further details on the cited sites can be found in Supplementary Material (Table 1SM).

Materials AND Methods

Core B24

The core B24 (40°48′09″N, 14°38′32″E; 30 m asl), drilled by Santo et al. (2019) at the sinkhole depocenter (Fig. 2b), intercepted the entire post-collapse infilling. This is characterized by 50 meters of lacustrine silts alternated with sands and gravels (Fig. 4) resting on the primary and reworked products of the CI. The thinly layered lacustrine silts and clays often include plant-rich horizons.

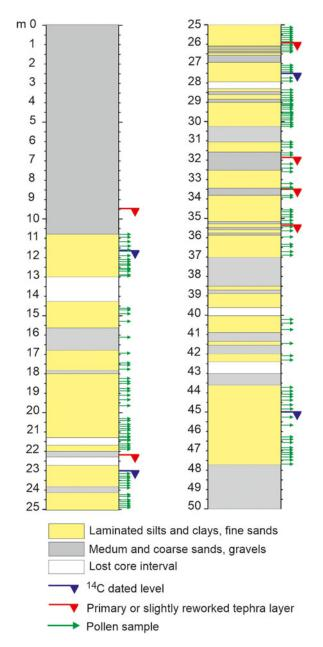


Figure 4. Core B24 log with position of pollen samples, dated levels, and tephra layers.

Locally, coarser levels made up of carbonate gravels are also present. Throughout the infilling it is possible to identify ashy and sandy layers of pyroclastic origin as well as pumice fragments. Due to the presence of frequent coarse levels, some core intervals were lost during drilling operations (for details see Santo et al., 2019).

Pollen analysis

Pollen analysis was undertaken on 70 samples collected in the fine-grained intervals of the B24 core, between 10.80 and 47.60 m depth (Fig. 4). Samples were treated with a chemical-physical procedure including HCl and HF digestion, ultrasonic sieving at 200 μm and 10 μm, and ZnCl₂ separation. A detailed pollen diagram was constructed (TiliaGraph; Grimm, 2004) with almost all recognized taxa (very rare taxa excluded) plotted against core depth (cm). Diagram zonation was provided by TiliaGraph through constrained cluster analysis, which measures samples' similarity, in terms of distance in a multidimensional space, by respecting their stratigraphical order (for details see Di Donato et al., 2008, 2009). Particular attention was devoted to the recognition of anthropogenic indicators that were grouped following their significance with respect to the different human activities: tree crops, cereal crops, ruderals, grazing practices, and fire activity. A synthetic diagram was built with taxa and groups of taxa, as indicated in Table 1, with the aim of better visualizing the evolution of the landscape and environmental setting as well as the anthropogenic activities. Indeterminate grains, spores, and non-pollen palynomorphs (NPPs) were excluded from the pollen sum for the calculation of AP and NAP percentages.

Wood analysis

Wood analysis was carried out on six samples taken from the B24 core at 36.10, 36.15, 36.20, 38.90, 39.50, and 45.00 m depth. Samples were directly observed under a RL (reflected light) microscope at different magnifications (from $100 \times$ to $400 \times$), with the support of atlases (Schweingruber, 1978) and reference wood material. For each sample, three wood sections (transverse, radial, and tangential) were observed, in order to recognize the anatomical elements useful for taxonomic determination.

Tephrostratigraphy

Two kinds of volcaniclastic deposits, identified as primary tephra and reworked volcaniclastic layers, were recognized within the sediments of the FSV sinkhole. Primary tephra were well-sorted, sandy layers characterized by a sharp basal contact with lacustrine sediments. Reworked volcaniclastic layers contained sparse, up to cm-sized pumice fragments embedded in a sandy volcaniclastic matrix. Eleven samples from the two categories, labelled with an alphanumeric code (SV- for San Vito, numbers for the depth in meters), were recovered. Samples were repeatedly wetwashed in a + 3-phi sieve to remove the clayey fraction. Grain size and lithological component analyses were performed on the residue after pretreatment up to the +2-phi fraction. A standard working methodology was set to analyze glasses of the juvenile component of the two categories of samples: 30 and at least 100 juvenile fragments were extracted from +1- and +2-phi fraction of primary and reworked volcaniclastic layers, respectively. The fragments were embedded in epoxy resin and suitably polished

Table 1. List of taxa and taxa groups as plotted in the synthetic pollen diagram

Taxa/Groups	Group composition	Ecological meaning	
Montane forest	Abies, Fagus	cool – humid	
	Pinus spp.	none	
Deciduous forest	Quercus, Carpinus, Ostrya, Tilia, Acer, Ulmus, Fraxinus ornus, Hedera	temperate	
Wet Woodland	Alnus, Corylus, Populus, Fraxinus, Salix	humid soil/ waterlogged	
Marsh/Water plants	Cyperaceae, <i>Typha</i> , <i>Lythrum</i>		
Mediterranean forest	Quercus ilex, Forsytia, Phillyrea, Pistacia, Cistus, Ziziphus, Coriaria mirtifolia, Ericaceae	warm – dry	
Arboreal Pollen (AP)	All tree and shrub taxa	forest cover rate	
Non Arboreal Pollen	All herb taxa	open landscape – dry	
Tree crops	Olea	crops	
	Juglans, Vitis, Castanea		
Anthropogenic herbs	Cereals, Brassicaceae		
	Rumex, Plantago, Urtica, Urticaceae, Lamiaceae, Apiaceae, Mercurialis, Artemisia	ruderal	
	Cichorieae, Asteroideae, Ranunculaceae, Fabaceae	grazing	
Coprophilous fungi	Various spp.		
Trilete spores	Various spp.	fire	
Microcharcoals	≥ 20 µm		

for SEM–EDS chemical analysis. About 30 individual chemical data points were acquired on primary tephra, and at least 50 individual glass analyses points on different clasts were obtained on reworked volcaniclastic layers. The analyses were carried out at the DiSTAR SEM laboratory (University of Naples Federico II). The micro-analytical measurements were performed using a Field Emission Scanning Electron Microscope (FESEM) Zeiss Merlin VP Compact, used together with an X-ray energy dispersion spectrometer (EDS) and an X-ray wavelength dispersion spectrometer (WDS), equipped with four analytical crystal(s). Operating conditions and standards used for calibration are reported in Totaro et al. (2022).

Radiocarbon dating

The chronological framework of the B24 core was established through four ¹⁴C analyses. In particular, bulk samples were collected at 11.60, 23.50, and 27.50 m depth. Wood remains, collected at 45.00 m depth, were already dated by Santo et al. (2019). Samples at 23.50 and 27.50 m depth were pre-treated at iCONa (isotopic mass spectrometry laboratory) of the Department of Environmental, Biological and Pharmaceutical Sciences and Technologies of University of Campania. Radiocarbon dating was performed by accelerator mass spectrometry using the dedicated beam line of the HVEE 3 MV Tandem accelerator installed at the INFN–LABEC laboratory in Florence. Samples at 11.60 and 45.00 m depth were dated with the same protocol at the CIRCE laboratory of the University of Campania Luigi Vanvitelli.

Results

The pollen diagram

Among the 70 analyzed samples, 61 were rich in pollen grains, the others were very poor or barren and therefore were excluded from

the diagrams. Pollen sums ranged from 120 to 1200 grains; 66 taxa were identified; concentration values ranged from 4300 to 181,000 grains/gram of sediment. Two main compositional pollen zones were identified in the detailed diagram (Fig. 5).

Zone 1

Zone 1 is represented by 38 samples, from the base of the analyzed core interval up to ~18 m depth (Fig. 5). Cluster analysis allows subdividing the Zone 1 in four subzones (a, b, c, d). In subzone 1a, the AP curve shows values over 80%, identifying a closed landscape (sensu Favre et al., 2008) around the Fossa San Vito lake. The AP value decreases to 35% in subzone 1b and rises again, oscillating around 80%, in subzones 1c and 1d. Tree assemblages are dominated by deciduous Quercus, Carpinus, Ostrya, and Q. ilex, the latter showing a fluctuating decreasing trend from the base to the top of the zone. Carpinus is well represented only in subzone 1a and decreases drastically from subzone 1b. Concerning other deciduous forest elements, Hedera shows two peaks of ~25% at the end of subzone 1a (31 m) and in subzone 1c. Floodplain forest taxa (mainly Alnus and Corylus) do not show high percentages, whereas the montane forest is essentially represented by Fagus, which exhibits some peaks in subzones 1a and 1b but decreases in 1c and 1d. Vitis is almost constantly present throughout Zone 1, with values around 2-3%. Olea, Juglans, and Castanea start to be present from subzone 1c. The herb assemblages have very low amounts but show an increase in subzones 1b and 1c in concurrence with the AP declines. Only a few pollen grains of cereals are present in subzones 1b-d. Cyperaceae are constantly present but in low percentages, whereas Myriophyllum shows a significant increase in subzones 1c and 1d. In this same core interval, it is interesting to report the presence of eggs of Filinia longiseta (sensu Van Geel, 2001; Fig. 6a), a common and cosmopolitan planktonic rotifer usually occurring in shallow lakes and variety of small water bodies, known to be a valuable indicator of eutrophic waters (Karabin, 1985; Berzins

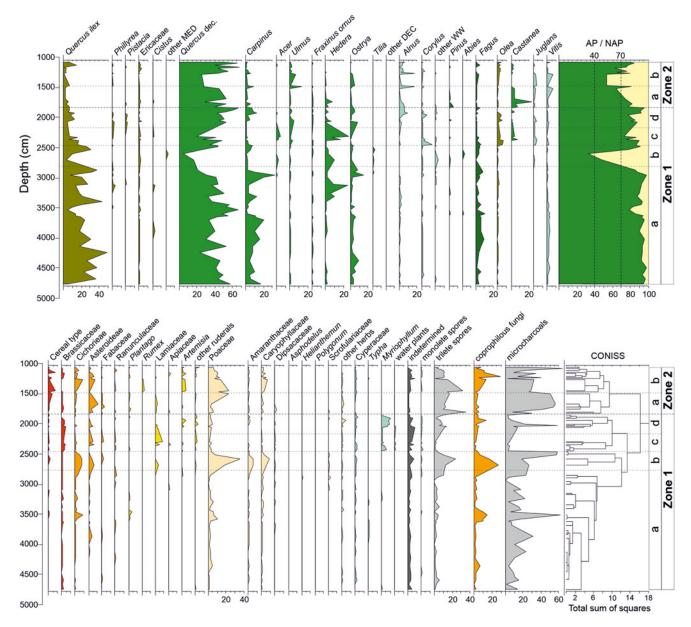


Figure 5. Detailed pollen diagram with pollen zones (CONISS). Taxa percentages are plotted against depth (cm). Taxa colors reflect group composition as indicated in Table 1. MED = Mediterranean taxa; DEC = deciduous forest taxa; WW = wet woodland taxa; AP = arboreal pollen; NAP = non-arboreal pollen; Quercus dec. = deciduous species of Quercus.

and Pejler, 1989). Trilete spores and microcharcoals start to increase from subzone 1b where the coprophilous fungal spores achieve their highest percentages.

Zone 2

Zone 2 is represented by 18 samples, from ~18 up to 10.80 m depth, and is subdivided into two subzones (a, b). The AP curve shows an oscillating decreasing trend reaching its minimum at the beginning of subzone 2b and then a recovery up to the end of the zone (Fig. 5). The AP trend mainly follows the deciduous *Quercus* oscillations and is partly influenced by the wet woodland elements, dominated by *Alnus*, which progressively increase. *Vitis* and *Castanea* rise in this zone, the latter showing an notable peak in subzone 2a. *Fagus* is always present, yet with percentages lower than in Zone 1. The AP decline corresponds to progressive increase of herbs, dominated by Poaceae, Asteraceae, Lamiaceae,

Brassicaceae, and Caryophyllaceae. Cereals show higher values throughout the zone. In addition, significant amounts of trilete spores and microcharcoals occur in all zones, whereas coprophilous fungal spores show high percentages, especially in subzone 2b.

Wood anatomy

All the analyzed wood samples were poorly preserved, presumably due to the taphonomic processes occurring after sedimentation. In all cases, the wood was particularly deformed and compressed and, in two cases (samples at 36.10 and 36.20 m), almost lithified. Moreover, infiltration of various plant elements was evident in the sample at 39.50 m. This poor preservation state altered the anatomical characters, which made the identification rather problematic. However, it was possible to identify the key characters in two

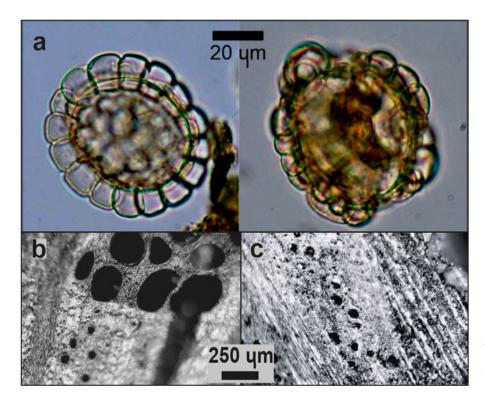


Figure 6. (a) Two specimens of *Filinia longiseta* (sensu Van Geel, 2001) found in the sample at 23.77 m depth; (b) transverse section of *Quercus cerris* L. (sample at 38.90 m); (c) transverse section of *Quercus ilex* L. (sample at 45.00 m).

samples, which led to species-level identification. The sample at 38.90 m depth was identified as *Quercus cerris* L. (Fig. 6b) and the sample at 45.00 m depth was identified as *Quercus ilex* L. (Fig. 6c).

Tephrostratigraphy

Based on grain-size data, the samples investigated can be classified as coarse-grained sands with a variable gravel fraction. Primary tephra layers are better sorted than slightly reworked ones, but the sorting also may have been influenced by the effects of subaqueous deposition. Analysis of the lithological components reveals the strikingly different characteristics of the primary and reworked tephra, the former being composed almost entirely of juvenile fragments, whereas in the latter the lithic (mostly limestone) clasts predominate over the juvenile fraction. Grain-size and lithological component diagrams of selected samples are reported in Supplementary Material (Figs. 1SM and 2SM).

The glasses of juvenile fragments extracted from the primary tephra and volcaniclastic layers were classified according to a total alkali silica diagram (TAS diagram; e.g., Le Maitre, 2005) and mainly fall in the phonolite–tephriphonolite and trachyte fields, which are typical compositions of the products of Campi Flegrei and Somma–Vesuvius eruptions (see Totaro et al., 2022, and references therein). The type-section of the primary pyroclastic fall deposits expected in the study area is shown in Figure 7. It was built, starting from the CI eruption (ca. 40 ka; Giaccio et al., 2017), on the basis of previous field investigations both along the limestone mountains bordering the Sarno Plain and in the tectonokarstic basins on top of reliefs (Sulpizio et al., 2006; Petrosino et al., 2009; Vogel et al., 2016b; Di Vito et al., 2019a, 2024).

The thickest pyroclastic-fall deposits in the area were emplaced by the caldera forming CI eruption from Campi Flegrei and the Pomici di Base (ca. 22 ka; Santacroce et al., 2008) and Mercato (ca. 9 ka; Santacroce et al., 2008) eruptions from

Somma-Vesuvius. The deposits from sustained column phases of sub-Plinian events (e.g., AP2, CE 472 Pollena, CE 1631 Somma-Vesuvius eruptions) are also recorded in the San Vito sinkhole area. Bearing in mind the primary pyroclastic deposits possibly emplaced in the area, for which a rich database is available in the literature (e.g. Santacroce et al., 2008; Smith et al., 2011; Tomlinson et al., 2012; Totaro et al., 2022, and references therein), we compared their chemical compositions with those of juvenile fragments extracted from the FSV sequence. Apart from the three primary tephra, the glasses of which have a homogeneous chemical composition, the results of the analyses of the reworked volcaniclastic layers clustered to identify different sourcing eruptions starting from CI. On these clusters, we used a "first appearance" approach, considering the age of the emplacing eruptive event a post-quem age constraint for the layer in which we found the juvenile fragments of a specific Campi Flegrei or Somma-Vesuvius eruption (Fig. 7) for the first time. These correspond well with the primary products found in outcrops of the area (see the type-section of Fig. 7). Under this premise, some reworked layers (e.g., SV 27.70) were not useful to provide an age constraint, because only juvenile fragments from eruptions older than the inferred chronostratigraphic position were found within them.

The results on the analyzed samples, from the deepest to the topmost, are reported in Table 2. Figure 8 illustrates a selection of chemical diagrams. The full set of chemical data and diagrams is reported in Supplementary Material (Fig. 3SM), along with the detailed discussion on tephra attribution.

Core chronology

The results of ¹⁴C dating, shown in Table 3, indicate that the base of the analyzed sedimentary succession is older than 5473 years. The deepest sample, consisting of evergreen oak wood, was dated by Santo et al. (2019). The other ages, which are part of

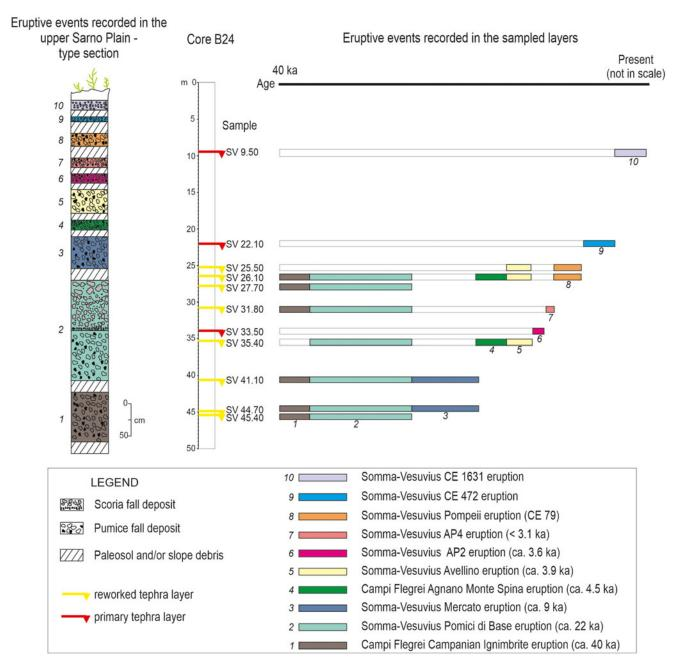


Figure 7. Left: type section of the pyroclastic fall deposits cropping out in the upper Sarno Plain (the same area of Fig. 3); the thicknesses shown for the single layers are the maximums recorded in the area. Right: plot of the eruptions found in the San Vito succession; red flag = primary tephra (mono-component); yellow flag = reworked tephra (poly-component). See text for further details.

this work, were obtained on bulk sediment samples. Calibration of radiocarbon ages was obtained through the IntCal 13.14C dataset, with Calib 8.2 (Reimer et al., 2013).

Discussion

The robustness of the core chronology, which is the basis of any cross-correlation between different data sets, is clearly shown in the age-depth graph (Fig. 9) in which the chronostratigraphical positions of all tephra samples fall very close to the segments joining the ¹⁴C ages. Despite the reliability and consistency of all chronological markers, the frequent alternation of fine- and coarse-grained levels is evidence that deposition in the San Vito

sinkhole occurred at different sedimentation rates and that the use of an age model based on average values (Fig. 9) could lead to spurious correlations among data sets. For this reason, we opted to construct a synthetic pollen diagram plotted against depth, with the age added as a secondary scale (Fig. 10).

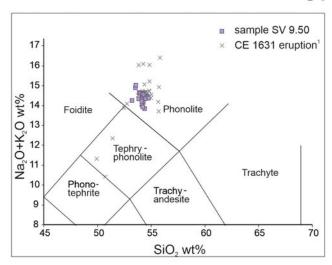
Volcanological implications

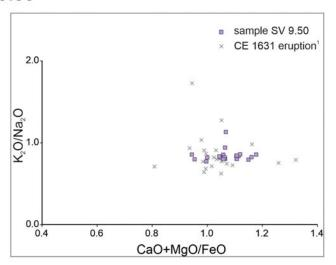
The widespread occurrence of juvenile clasts from the CI (Campi Flegrei), Pomici di Base, and Mercato (Somma-Vesuvius) eruptions in the basal part of the FSV core sediments is consistent with the distribution of the pyroclastic fall deposits of these eruptions, which are often found as thick primary deposits on the

Table 2. Summary of the attribution of the primary and reworked tephra embedded in the San Vito sequence, with the age constraints derived from tephrostratigraphic analysis. Abbreviations: Tr = trachyte; Tr-ph = trachy-phonolite; Ph = phonolite; Ph = phonolite; Ph = tephriphonolite; Ph = tephriphonolite; Ph = tephriphonolite; Ph = trachy-phonolite; Ph = phonolite; Ph = tephriphonolite; Ph =

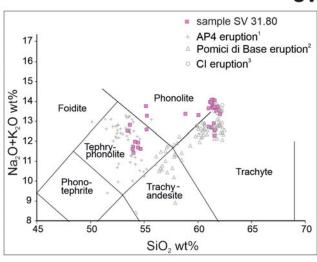
Sample SV	Туре	Cluster	Juvenile fragments	Chemical composition	SiO ₂ wt%	K ₂ O/Na ₂ O	Eruption	Age	Age of the SV layer
45.40	Reworked	2	pumice	Tr-ph	61.7-57.6	>2.0	Pomici di Base	ca. 22 ka (1)	Not younger than 22 ka
		1	pumice	Tr-ph	~61	~1.1	Campanian Ignimbrite	ca. 40 ka (2)	
44.70	Reworked	3	pumice	Ph	~59	~0.9	Mercato	ca. 9 ka (1)	Not younger than 22 ka
		2	pumice	Tr-ph	61.7-57.6	>2.0	Pomici di Base	ca. 22 ka (1)	_
		1	pumice	Tr-ph	~61	~1.1	Campanian Ignimbrite	ca. 40 ka (2)	
41.10	Reworked	3	pumice	Ph	~59	~0.9	Mercato	ca. 9 ka (1)	Not younger than 9 ka
		2	pumice	Tr-ph	61.7-57.6	>2.0	Pomici di Base	ca. 22 ka (1)	_
		1	pumice	Tr-ph	~61	~1.1	Campanian Ignimbrite	ca. 40 ka (2)	
35.40 Reworked	Reworked	3	pumice	Ph	57.6-54.6	0.7-1.4	Avellino	3870 cal yr BP (3)	Not younger than 3.87
		2	pumice	Tr	~60	~2.3	Agnano Monte Spina	ca. 4.5 ka (4)	— ka
		1	pumice	Tr-ph	61.7-57.6	>2.0	Pomici di Base	ca. 22 ka (1)	_
33.50	Primary		pumice	Ph	~56	1.0-1.8	AP2	3615 cal yr BP	3.61 ka
31.80 R	Reworked	3	leucite-bearing pumice	Ph to Tph	~54	0.8-1.6	AP4	Uncertain age	Not younger than ca. 3.3 ka (5)
		2	pumice	Tr-ph	61.7-57.6	>2.0	Pomici di Base	ca. 22 ka (1)	_
		1	pumice	Tr-ph	~61%	~1.1	Campanian Ignimbrite	ca. 40 ka (2)	_
27.70	Reworked	2	pumice	Tr-ph	61.7-57.6	>2.0	Pomici di Base	ca. 22 ka (1)	Not useful to provide
		1	pumice	Tr-ph	~61	~1.1	Campanian Ignimbrite	ca. 40 ka (2)	age constraints
26.10	Reworked	4	leucite-bearing pumice	Ph	~55	1.0-1.5	CE 79	CE 79	Not younger than CE 79
		3	aphyric pumice	Ph	57.6-54.6	0.7-0.8	Avellino	3870 cal yr BP (3)	
		2	pumice	Tr	~60	~2.3	Agnano Monte Spina	ca. 4.5 ka (4)	
		1	pumice	Tr-ph	~61	~1.1	Campanian Ignimbrite	ca. 40 ka (2)	
25.50	Reworked	2	leucite-bearing pumice	Ph	~55	1.0-1.5	CE 79	CE 79	Not younger than CE 79
		1	aphyric pumice	Ph	57.6-54.6	0.7-0.8	Avellino	3870 cal yr BP (3)	
22.50	Primary		scoria	Foi to Ph-teph	48.1-52.6	~0.8	Pollena	CE 472	CE 472
9.50	Primary		scoria	Low-silica Ph	~54	0.8-1.1	CE 1631	CE 1631	CE 1631

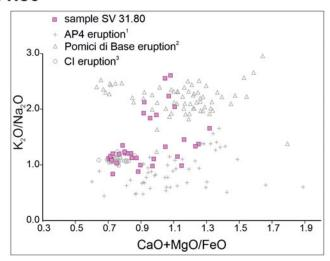
SV 9.50



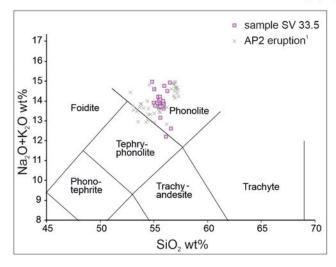


SV 31.80





SV 33.50



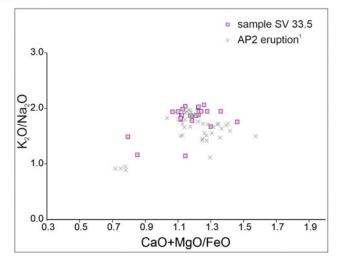


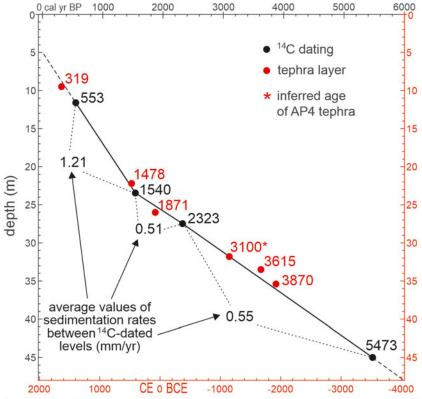
Figure 8. Total alkali-silica diagrams (on the left) and $(CaO + MgO)/FeO vs K_2O/Na_2O$ diagrams (on the right) for glasses extracted from juvenile fragments of three selected tephra layers compared to the products of the correlative eruptions. (1) Data from Santacroce et al. (2008); (2) data from Pappalardo et al. (2018); (3) data from Tomlinson et al. (2012).

Table 3. Results of radiocarbon dating. Calibration data set: IntCal13.14c (Reimer et al., 2013). The sample at 45.00 m depth was dated by Santo et al. (2019)

Depth (m)	Lab code	Material	Radiocarbon age yr BP	cal yr BP 1σ (68.3)	cal yr BP 2σ (95.4)	Median probability cal yr BP (AD/BC)
11.60	DSH8644_SD	bulk	550 ± 32	528-623	515-632	553 (1397 AD)
23.50	iCONa21_35	bulk	1656 ± 47	1420-1686	1409-1693	1540 (410 AD)
27.50	iCONa21_36	bulk	2310 ± 52	2160-2362	2151-2488	2323 (374 BC)
45.00	DSH7986_W	wood	4730 ± 26	5531-5572	5327-5578	5473 (3524 BC)

slopes of the mountains bordering the Sarno Plain (see Fig. 7). The age of 5473 cal yr BP, obtained at the base of the FSV sequence, is in good agreement with the occurrence of glasses of the previously mentioned eruptions in the deepest part of the cored sediments. In fact, between 9 and ca. 6 ka both volcanic sources experienced periods of quiescence interrupted by poorly

known low-magnitude explosive events (e.g., MA eruptions occurring between Mercato and Avellino events at Somma–Vesuvius; Branca et al., 2023, and references therein), the products of which did not reach the Sarno Plain. From about 4.5 ka, which is the age of the Agnano Monte Spina eruption (Campi Flegrei), recurrent Plinian and sub-Plinian activity



depth (m)	material	cal yr BP	cal yr CE/BCE	Note
9.50	tephra	319	1631 CE	1631
11.60	bulk	553	1397 CE	¹⁴ C dating
22.20	tephra	1478	472 CE	Pollena
23.50	bulk	1540	410 CE	¹⁴ C dating
26.00	tephra	1871	79 CE	Pompeii
27.50	bulk	2323	373 BCE	¹⁴ C dating
31.80	tephra	3100	1050 BCE	AP4
33.50	tephra	3615	1666 BCE	AP2
35.40	tephra	3870	1921 BCE	Avellino
45.00	wood	5473	3523 BCE	¹⁴ C dating

Figure 9. Age/depth plot of the B24 core. The black line represents the linear interpolation between median probabilities of ¹⁴C-dated levels (black dots). Average values of sedimentation rates between dated levels are shown on the left side of the line. Red dots indicate the chronostratigraphical positions of recognized tephra layers. Stratigraphical positions and ages of all chronological markers are detailed in the table below the graph.

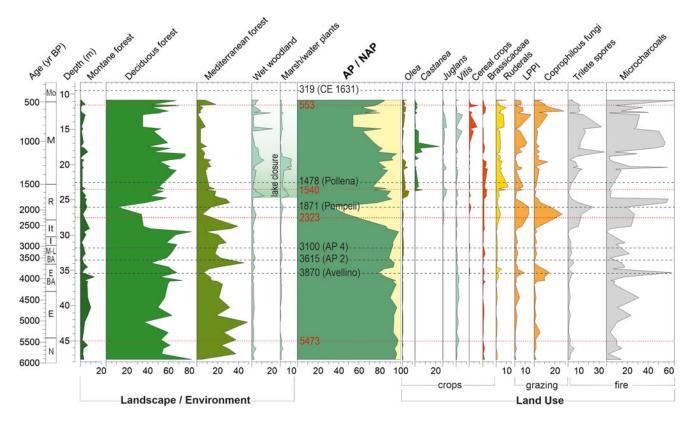


Figure 10. Synthetic pollen diagram with taxa groups plotted against depth (for group composition see Table 1). The age is added as a secondary axis. Horizontal dashed black lines indicate the positions and ages of tephra layers connected to known eruptions of Vesuvius volcano. Horizontal dotted red lines indicate the positions and ages of ¹⁴C-dated levels. N = Neolithic; EBA = Early Bronze Age; M-LBA = Middle-Late Bronze Age; I = Iron Age; It = Italic period (corresponds to the conventional Greek period as defined in southern Italy); R = Roman period; M = Middle Ages; Mo = Modern Age; LPPI = local pastoral pollen indicators.

occurred mainly at Somma-Vesuvius, whose fingerprints helped construct the chronostratigraphy of the FSV sequence.

The positions of both primary and reworked tephra samples in the age-depth graph of Figure 9, falling very close to the segment joining the ¹⁴C ages, testifies to the validity of the "first appearance" approach for glass clusters belonging to poly-component tephra, and allows further constraining of the tephra age itself. In fact, the remobilization of the pyroclastic fall deposits, emplaced by the sustained column phase, should have occurred shortly after the eruptive event, with their juvenile fragments being mixed in the lacustrine sediments with other juvenile clasts from previous eruptions. Absence of the respective primary tephra in the cored sequence may be due to the expected much reduced thickness, which makes its identification difficult, especially when it is shortly followed by deposition of remobilized sediments. To corroborate this statement, the isopach maps of the main sustained column deposits of the last 5 ka spread towards the Sarno Plain are shown in Figure 11. The FSV area is somewhat peripheral for most of the explosive events of this time span. For the AP eruptions in particular, the cumulative distribution of the primary phases recognized by Rolandi et al. (1998), as reported in Lirer et al. (2001), is shown. Andronico and Cioni (2002) detailed the distribution of the products of the single AP eruptions, from which emerges that the AP2, corresponding to the second protohistoric eruption of Rolandi et al. (1998), and AP3, AP4, and AP5 (corresponding to three different phases of the third protohistoric eruption of Rolandi et al., 1998) emplaced more than 15 cm of pyroclastic fall deposits in the Poggiomarino area, ~2 km closer to the volcano than FSV, in the same dispersal direction.

Hence, we can hypothesize that the thickness of primary pyroclastic fall deposits of these eruptions that never exceeded 10 centimeters reached the FSV area.

In fact, we found the primary tephra of the AP2 eruption (3615 cal yr BP in volcaniclastic layer SV 33.50), the most intense of the AP series, whose distal equivalent has been found on land from Piana di Fondi in Latium to Raganello Basin in Calabria (Sevink et al., 2020). We also clearly identified, among the glasses of volcaniclastic layer SV 31.80, the cluster from the AP4 eruption, for which a precise age is not available in literature. Our data contribute a further clue to the inconsistency of the 2800 cal yr BP age attributed by Rolandi et al. (1998) to the initial phase of the third protohistoric eruptive period, as already suggested by Insinga et al. (2020) in the light of several findings in marine cores. Moreover, the age of AP4, inferred from our age model at the SV 31.80 sample depth, is not younger than 3100 yr (Fig. 9), because the AP4 glasses make up a cluster in this remobilized tephra layer. This is in good agreement with the conclusion of Vogel et al. (2016b), who suggested that the presence of a very weak initial pedogenetic transformation between the AP2 and AP3 tephra deposits at Scafati, near Pompeii, is incongruent with the 500-year time gap hypothesized between these two eruptions.

The Sarno Plain in the Pre-Protohistoric period (ca. 6000-2750 BP)

From the base of the succession up to \sim 30 m depth, a dense forest cover characterized the landscape around the Fossa San Vito (FSV) lake, as indicated by AP percentages over 80% (Fig. 10).

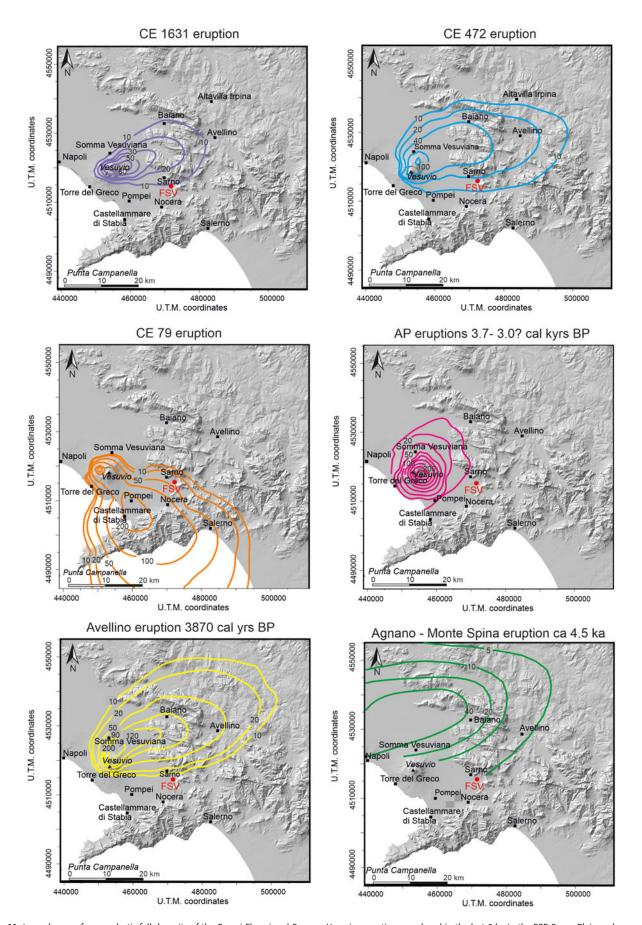


Figure 11. Isopach maps for pyroclastic fall deposits of the Campi Flegrei and Somma-Vesuvius eruptions emplaced in the last 6 ka in the ESE Sarno Plain and along the reliefs bordering the same sector of the plain. Isopachs of Somma-Vesuvius eruption from Lirer et al. (2001) and isopachs of the Campi Flegrei Agnano Monte Spina eruption from de Vita et al. (1999). Thickness data (in cm) for the isopachs.

The woods surrounding the lake were mainly composed of evergreen and deciduous oaks. Wood analysis confirms the presence of *Q. ilex* and allows (at least one of) the deciduous oak species to be attributed to *Q. cerris* (Fig. 6b and c). The spread of *Q. ilex* in the area was also attested by anthracological analysis performed on charred frustules recovered from the holes of Early Bronze Age huts found at Foce (Fig. 3a; Marzocchella et al., 1999). At the nearby Iron Age site of Longola (Fig. 3b), the palisades that embanked the canals mainly consisted of *Q. robur* and *Q. cerris* (Albore Livadie and Cicirelli, 2003).

On the basis of chronological markers, this core interval likely covers the upper Neolithic up to the Iron/Italic Age. The relative stability of the forest cover during this period suggests that the occurrence of major volcanic eruptions, three of which are recorded in the B24 stratigraphy as primary or slightly reworked tephra (Avellino, AP2, and AP4), did not appear to have affected the local vegetation. Figure 11 shows that FSV is located somewhat on the periphery of the isopach maps for these eruptive events, indicating the deposition of very thin pyroclastic fall layers, which were not thick enough to significantly affect the tree cover in the area. Indeed, the slight but clear AP% reduction recorded in conjunction with the Avellino tephra cannot be related to the effects of the eruption but rather to human activities, being coincident with the presence of ruderals and grazing indicators (Fig. 10).

It is notable that Deciduous and Mediterranean forest associations show an opposition throughout the Pre-Protohistoric period (Fig. 10). This contrast suggests a climatic significance, indicating periods of greater aridity during the periods of evergreen oak expansion alternating with periods of greater humidity when this is reduced in favor of deciduous species. The frequent lithologic changes in the core, and consequent variations in sedimentation rates, prevent understanding whether these fluctuations are cyclical, and thus relatable to the Holocene climatic shifts (Bond et al., 1997; Mayewski et al., 2004; Kaniewski et al., 2018; Di Rita and Magri, 2019).

Recognition of climate-driven vegetation oscillations is not always easy in continental records that are more affected by local environmental conditions and/or the effects of anthropogenic activities. In this case, the geographic position of the FSV lake and the scant presence of anthropogenic indicators (except for some coprophilous fungi that are excluded from the base sum) in the pollen spectra of the Pre-Protohistoric period made it possible to record natural variations in vegetation. In fact, the lake position at ~45 m asl, at the base of steep slopes reaching 800 m asl, allowed pollen from different vegetation belts to reach and be deposited into the basin. The pollen source area can be identified in a quite restricted but diversified geographic area, including the plain to the WSW of the sinkhole and the lower alluvial slopes up to the plateaus towards the NE. After the Pre-Protohistoric period, the stronger human effect on vegetation prevents any climatic influence to be identified.

The scattered occurrence of anthropogenic indicators suggests a limited presence of settlements or anthropogenic activities near the FSV lake during most of the Pre-Protohistoric interval, except in the period straddling the Avellino eruption (Fig. 10). It is important to point out that archaeological evidence from the Neolithic to the Bronze Age in this area is limited to a few archaeological excavations (Fig. 3a; Table 1SM), which do not provide an extensive territorial settlement picture. In this regard, pollen data acquire even greater value because they can provide indication of land use even for periods that are poorly represented in

the archaeological record. The scarcity of archaeological data in this period is also related to the burial of ancient soils by significant thicknesses of primary and reworked volcanic material (Di Vito et al., 2019a). For example, major flood events occurred in a large area of the Campania Plain following the main Vesuvius eruptions (Di Vito et al., 2019a, b, 2024) and strongly influenced the subsequent repopulation (Di Vito et al., 2013). This particular condition makes it difficult to reach prehistoric levels except by deep investigation. Even the stratigraphic sequence of the B24 core shows frequent arrivals of coarse volcanic material that are important chronostratigraphic markers, essential for the correlation between paleoenvironmental and archaeological data. In particular, the recognition of Avellino (slightly reworked), AP2 (primary), and AP4 (slightly reworked) tephra layers allowed precise attributions of the Bronze Age periods (Middle Bronze Age 1-2 between Avellino and AP2; Middle Bronze Age 3 and Late Bronze Age between AP2 and AP4).

Between 5473 and 3870 cal yr BP, anthropogenic activities are evinced by the occurrence of grazing indicators (coprophilous fungi and local pastoral pollen indicators [LPPI]) associated with cereals, ruderal taxa, and fires (Fig. 10). This time interval covers the Eneolithic and part of the Early Bronze Age, for which the archaeological evidence, although scarce, indicates that the area was frequented. In conjunction with the Avellino tephra layer, a peak of microcharcoals indicates the occurrence of fires, most probably related to anthropogenic activities rather than to the effects of the eruption, as expected in a distal area that was not reached by ballistic ejecta and where only a very reduced thickness of pyroclastic fall deposit was emplaced (Fig. 11). In fact, the concomitant reduction in AP% is due to the decline of the Mediterranean forest that must have been present in the vicinity of the lake, where the anthropogenic activities probably developed. The presence of an Early Bronze Age (EBA) stable settlement at Foce (Fig. 3a) is documented by the discovery of structures for either sheltering animals or foodstuffs (Marzocchella, 1986, 1994; Marzocchella et al., 1999), whereas no archaeological evidence of Middle Bronze Age (MBA) 1-2 has been reported so far in the area. This could be linked to the previously mentioned burial of ancient soils even if a socioenvironmental derangement linked to the eruptions was not excluded (Di Lorenzo et al., 2013).

The widespread re-occupation of the Campania territory after the Avellino eruption only started from the MBA3, as indicated by archaeological evidence (Di Lorenzo et al., 2013). With regard to the Sarno Plain, human presence is indicated in this period at Longola and San Giovanni (Fig. 3a). Since pollen data suggest scant anthropogenic activities in the FSV lake surroundings between the Avellino and AP4 eruptions, it is possible that such activities were taking place in more distant areas, outside the FSV pollen source area. The same can be said for the Iron Age, when the Sarno Plain was very often frequented, as indicated by necropolises and the well-known settlement of Longola (Fig. 3b), but anthropogenic indicators are very few and not very significant in the FSV record after the AP4 eruption (Fig. 10).

During most of the Pre-Protohistoric period, *Vitis* is continuously present in the B24 core with percentages above 2% (Fig. 10). The wild variety of *Vitis*, a natural component of the floodplain forest undergrowth, was certainly present since the beginning of the Holocene in the wetlands of the alluvial–coastal plains of southern Italy (Russo Ermolli et al., 2011). Evidence of the earliest form of cultivation in Campania occurs in the Pertosa Cave (Vallo di Diano) during the M/LBA as a large quantity of *Vitis vinifera*

seeds (Breglia et al., 2019). In the Sarno Plain, its constant presence from ca. 6000 up to ca. 3100 BP (late Neolithic to the end of the Bronze Age) near the banks of the FSV sinkhole is probably related to the wetness condition of the pond that favored the growth of the wild species. Regardless of these pollen results, however, grape cultivation and pressing for wine production has been proven with certainty to have existed at the Longola site in the Iron Age (Celant, 2011; Delle Donne, 2011).

The scattered presence of cereal pollen throughout the Pre-Protohistoric period (Fig. 10) indicates that the area around the FSV lake, as well as the entire Sarno Plain, was also exploited for grain cultivation. This was also evinced by the recovery of cereal pollen and seeds of *Triticum dicoccum* Schübl and *Hordeum vulgare* L. in the Iron Age levels of Longola (Celant, 2011; Delle Donne, 2011; Di Maio et al., 2011).

The onset of severe anthropogenic effects

Starting from ~30 m depth, pollen data show a sudden increase in anthropogenic indicators associated with a similarly rapid decline in forest cover, which reaches its lowest level in relation to the Pompeii eruption (Fig. 10). This long time interval, between AP4 (ca. 3100 BP) and CE 79, is characterized by a volcanic quiescence, possibly interrupted only by the low-intensity AP6 eruption, which did not affect the Sarno Plain. This certainly favored intensive exploitation of the plain and the emergence of major urban centers, such as Pompeii, Nuceria, and Stabiae (e.g., Ruffo, 2012). In fact, during this period there is a succession of different cultural processes, including the Samnitization of the fourth century BCE and the Roman advance, from the third century BCE onward (Seth et al., 2023). In this dynamic cultural context, the major cities of the plain cannot be considered in isolation from their hinterland in which they were geographically, politically, and culturally embedded and to which they were economically dependent (Seiler, 2008). In fact, the presence of necropolises, monumental buildings (theatre, extra-urban sanctuary), and important infrastructure, such as the Serino aqueduct and the via Popilia, testify to the cultural and economic vitality of the entire plain, whose management was probably divided among the major cities (Vogel et al., 2012). Further evidence of the economic importance of the Sarno Plain is the presence of 140 villae rusticae (farms), devoted to agricultural production, which was of vital importance for the economy of the entire region (Seiler et al., 2011; Vogel et al., 2012, 2016a). Added to this are the traces of agrarian subdivision of the land, found even around the FSV site (Soricelli, 2002; Ruffo, 2012), which are also mentioned in historical sources (e.g., Liber Coloniarum).

In addition to deforestation, human activities in the open surroundings of FSV were mainly devoted to grazing and secondly to cereal crops. The large amounts of fire indicators, recorded in the B24 core all through this period, may be ascribed partly to slash and burn practices. The strong reduction in AP affected both Mediterranean and deciduous associations, suggesting that intensive deforestation occurred not only in the area closer to the FSV, but also on the higher slopes. This wood exploitation was certainly linked to the high demand for timber for the construction of buildings and infrastructure. In addition, the need of quarries for the extraction of stone materials can be a further cause of deforestation involving the deciduous species growing on the calcareous Sarno slopes.

The local character of this deforestation phase can be deduced from its absence in the regional pollen records of southern Italy where intensive widespread deforestation is only recorded from the Late Roman–Medieval period (Di Donato et al., 2008; Di Rita et al., 2018; Di Lorenzo et al., 2021, 2023).

After the Pompeii eruption

Soon after CE 79, pollen data indicate a rapid recovery of the forest cover (both Deciduous and Mediterranean associations) in the surroundings of the FSV lake and an almost total absence of anthropogenic indicators (Fig. 10). The archaeological evidence of the post-eruption period in the upper Sarno valley is scarce, confirming what emerges from pollen data.

This evidence indicates that the Pompeii eruption had a major effect on the entire Sarno Plain, regardless of the thicknesses of pyroclastic fall deposits that reached the different sectors (Fig. 11). In addition, most of the southwestern part of the plain was also reached by pyroclastic flows (e.g., Doronzo et al., 2022, and references therein), whose destructive power was decidedly higher with respect to pyroclastic fall, and could have resulted in a wide range of impacts, destruction, and loss of life. This means that the eruption directly affected the main economic centers of the plain by radiating its indirect effect throughout the territory they managed. This was also affected by the development of marshy areas following the irreversible damage to the plain irrigation system (Visone, 2004).

The phase of abandonment is followed by the progressive resumption of human activities, which is evinced by the increase of crops and grazing indicators coupled with a new and progressive decline of the evergreen oak curve (Fig. 10). This change indicates that economic recovery of the area occurred from the end of the second century CE, when the new agrarian subdivision of the plain is also dated (Soricelli, 1997).

From this time, a change in land use is evident. Land was no longer exclusively devoted to grazing and grain cultivation but shows the development of all tree crops (*Olea, Castanea, Juglans,* and *Vitis*) and the appearance of the cultivation of Brassicaceae. It has already been demonstrated that cabbage cultivation was widespread in Roman times (Cilliers and Retief, 2009), as stated by Pliny the Elder (NH 19, 139–141) and Columella (RR 10, 135). The role of cabbages in the vegetable production of Campania is extensively testified by pollen data at least since the first century BCE (Russo Ermolli et al., 2014; Vignola et al., 2022).

The cultivation of *Juglans* and *Castanea* in Campania is indicated since the Roman period. At Pontecagnano, intensive walnut crops are suggested by pollen data since the third century BCE (Russo Ermolli et al., 2011). At Neapolis, walnut and chestnut cultivation is recorded since the first century BCE (Russo Ermolli et al., 2014), while in the Gulf of Gaeta and in Lake Averno since the first century CE (Grüger and Thulin, 1998; Di Rita et al., 2018).

In the Late Roman Period (after 1540 BP) the practice of grazing recovered and, together with the tree crops, it continued all through the Middle Ages, without interruptions. Not even the Pollena eruption (CE 472) seems to have destabilized the agrarian system and the exploitation of the Sarno Plain, as also confirmed by the archaeological evidence. The reduced effects of this eruption, with respect to the CE 79 event, is probably related to the different dispersal and thickness of the volcanic products (Fig. 11), which did not deeply affect the main economic centers of the plain (De Simone et al., 2011).

The intensive *Castanea* cultivation, recorded in the B24 core at ~18 m depth (around 1000 BP; Fig. 10), can be ascribed with a

good degree of certainty to the direct control of the Abbey of Cava de' Tirreni. In fact, as quoted in Codice Diplomatico Cavense (cfr §2.3), this Abbey managed a wide territory, intensively cultivated with vineyards, orchards, cereals, legumes, oaks, and chestnuts. The same literary source mentions the distinction between the chestnut groves (castanietum), used for firewood, and the intentionally grafted chestnuts (insertetum), which produced a greater quantity and better quality of edible fruits (Vitolo, 1989; Squatriti, 2013). Afterwards, chestnut groves declined in favor of vineyards and cereal crops; walnut cultivation also shows a recovery. It is worth noting that the increase in Vitis is coincident with the growth of Ulmus (Fig. 5), suggesting a practice of viticulture with the support of elms, reported also by Passigli (1999) in the Pontine plain during the medieval period. Iannelli (1994) reported the presence of olive trees near Villa Venere in the Late Middle Ages.

The FSV lake evolution

After its formation at ca. 6000 cal. yr BP, the FSV lake was filled during periods of quiet laminated sedimentation alternating with deposits of coarse alluvial debris, coming from the adjacent slopes, and primary and reworked pyroclastic fall material. The natural reduction in the width and depth of the lake underwent an acceleration from 23.5 m depth (ca. 1500 BP), when average sedimentation rates increased from 5 to 12 m/ka (Fig. 9). This appears to be related to increased alluvial fan activity following the arrival of the Pollena eruption (CE 472) pyroclastic fall products (Di Vito et al., 2019a, 2024), whose traces in the core are recorded at 22.20 m depth.

The change in the lake size is also clearly inferred from pollen data, showing an increase in marsh plants and wet woodland taxa starting from the same core depth. In particular, the rise in Myriophyllum indicates that the lakeshores are approaching the pollen site while the concomitant expansion of Filinia longiseta (Fig. 6a) is a sign of reduced water depth and consequent reduced oxygenation. This rotifer can provide further environmental indications, being found in higher abundance in water bodies located within areas of intensive land use (Sudzuki et al., 1983) and developing most abundant communities at a temperature between 23° C and 31°C (Dumont, 1995). Contraction of the water body also allowed development of alder woods on the wet soils, closer to the pollen site. Furthermore, the presence of the Santa Apollonia church (fifth to ninth century CE) inside the sinkhole suggests that the lake was much reduced in size or even dried in early medieval times (Guarino and Nisio, 2010). Indeed, final closure of the lake is recorded in the pollen sequence at a depth of 10.80 meters, which corresponds to ca. CE 500 (Fig. 10). The last part of the infilling, exclusively made up of coarse material rich in pumice fragments (Fig. 4), was probably deposited in subaerial conditions. Within this core interval, the last primary tephra layer, corresponding to the CE 1631 Vesuvius eruption, is recorded at 9.50 m depth (Fig. 7).

CONCLUSIONS

This study provides the first well-dated long history of environmental and land-use changes in the Sarno Plain, an area that has witnessed the birth and development of important cultural centers, such as the Iron Age site of Longola and the Roman towns of Pompeii and Stabiae, buried by the catastrophic Vesuvius eruption of CE 79.

The recovery of a lacustrine succession covering the last 6000 years at the foot-slope of the Sarno Mts. gave us the exceptional opportunity to provide a valuable pollen record for the Campania region. The integrated use of ¹⁴C ages and tephrostratigraphy for the construction of a robust chronology had the advantage of crosschecking between the two datasets.

We demonstrated that most of the reworked volcaniclastic layers were emplaced soon after the eruptive events and thus their "first appearance" in the sedimentary record could be used as a chronological marker. This approach allowed us to assign an age of ca. 3100 cal yr BP to the protohistoric eruption AP4, hitherto poorly dated as younger than 2800 cal yr BP.

Interesting climatic interference was highlighted in the Pre-Protohistoric period, before strong anthropogenic effects, through the opposed oscillations of the deciduous and Mediterranean associations, marking periods of higher and lower humidity.

The chronology allowed identification of human activities in the different cultural periods, demonstrating the long-standing resilience of the populations that have inhabited this territory, which also interacted with the occurrence of numerous volcanic, even catastrophic, events. In-depth archaeological and historical knowledge has been essential to attributing variations in land use to a particular cultural facies and thus determining their major activities in the spatial setting. Pre-Protohistoric communities were mainly devoted to animal breeding and grain cultivation. Starting from the Roman period, extensive tree crops were added to these, with chestnut groves becoming the main crop of the medieval period.

Despite that the upper Sarno Plain was only reached by reduced thickness of pyroclastic fall deposits, it was indirectly influenced by the major eruptions that affected the southwestern sector of the plain, where the main economic centers developed both in Protohistoric and Roman times. In fact, our results show that, as expected, a thickness of pyroclastic fall tephra on the order of 10 cm did not affect either the tree cover or human activities in any significant way. On the other hand, the total destruction of the built environment and of social links, due to the large number of victims in the main towns during the CE 79 eruption, also had a profound effect outside the area directly affected by the lethal pyroclastic currents. This result can provide useful information for defining the limits of the area that could be exposed to the indirect effects of a possible future eruption.

Supplementary material. The supplementary material for this article can be found at https://doi.org/10.1017/qua.2024.30.

Acknowledgments. We thank two anonymous reviewers and the Editors for their careful reading of our manuscript and their many insightful comments and suggestions. The tephrostratigraphic analysis was financially supported by the National Recovery and Resilience Plan (NRRP), Mission 4, Component 2, Investment 1.3 - Project RETURN – CUP E63C22002000002.

REFERENCES

Albore Livadie, C., 2011. Gli insediamenti pre e protostorici dell'Alta Valle del Sarno. In: Cicirelli, C., Albore Livadie, C. (Eds.), L'abitato Protostorico di Poggiomarino-loc. Longola: Campagne di Scavo 2000–2004. l'Erma di Bretschneider, Roma, pp. 18–21.

Albore Livadie, C., Cicirelli, C., 2003. L'insediamento protostorico in località Longola di Poggiomarino: nota preliminare. La Parola del Passato 58, 88–128.

- Albore Livadie, C., D'Amore, L., 1981. Palma Campania (Napoli) resti di abitato dell'età del bronzo antico. Notizie Scavi di Antichità 34, 59–101.
- Albore Livadie, C., Vecchio, G., 2020. Nola. Croce del Papa: un Villaggio Sepolto dall'eruzione Vesuviana delle Pomici di Avellino. Collections du Centre Jean Bérard, Napoli.
- Amato, V., Aiello, G., Barra, D., Infante, A., Di Vito, M., 2021. Nuovi dati geologici per la ricostruzione degli ambienti marino-costieri del 79 d.C. a Pompeii. Rivista di Studi Pompeiani 32, 105–114. https://doi.org/10.48255/2240-9653.RSP.32.2021.08.
- Andronico D., Cioni R., 2002. Contrasting styles of Mount Vesuvius activity in the period between the Avellino and Pompeii Plinian eruptions, and some implications for assessment of future hazards. *Bulletin of Volcanology* 64, 372–391.
- Barone Lumaga, M.R., Russo Ermolli, E., Menale, B., Vitale, S., 2020. Exine morphometric analysis as a new tool for Citrus species identification: a case study from Oplontis (Vesuvius area, Italy). Vegetation History and Archaeobotany 29, 671–680. https://doi.org/10.1007/s00334-020-00771-5.
- Barra, D., Bonaduce, G., Brancaccio, L., Cinque, A., Ortolani, F., Pagliuca, S., Russo, F., 1989. Evoluzione geologica olocenica della piana costiera del Fiume Sarno (Campania). Memorie Società Geologica Italiana 42, 255–267.
- Berzins, B., Pejler, B., 1989. Rotifer occurrence and trophic degree. Hydrobiologia 182, 171–180.
- Bond, G., Showers, W., Cheseby, M., Lotti, R., Almasi, P., Demenocal, P., Priore, P., Cullen, H., Hajdas, I., Bonani, G., 1997. A pervasive millennial-scale cycle in North Atlantic Holocene and glacial climates. *Science* 278, 1257–1266. https://doi.org/10.1126/science.278.5341.1257.
- Branca, S., Cinquegrani, A., Cioni, R., Conte, A.M., Conticelli, S., De Astis, G., de Vita, S., et al., 2023. The Italian Quaternary volcanism. Alpine and Mediterranean Quaternary 36, 221–284.
- Breglia, F., Sellitto A., Larocca F., Minelli, A., Fiorentino, G., 2019.
 Interazione uomo-ambiente nel corso della protostoria nel Vallo di Diano (Salerno): nuovi dati dalle analisi archeobotaniche. Istituto Italiano di Preistoria e Protostoria, 54th Riunione Scientifica: Archeologia del Cambiamento. Modelli, Processi, Adattamenti nella Preistoria e Protostoria. Rome, 23–26 October 2019, Museo delle Civiltà, Comunicazioni e Poster Programma ed Abstract Book, p. 14.
- Buchignani, V., D'Amato Avanzi, G., Giannecchini, R., Puccinelli, A., 2008.
 Evaporite karst and sinkholes: a synthesis on the case of Camaiore (Italy).
 Environmental Geology 53, 1037–1044. https://doi.org/10.1007/s00254-007-0730.x
- Cappelli, G., 2011. La sconfitta di Sarno nel pensiero politico aragonese. In: Abbamonte, G., Barreto, J., D'Urso, T., Perriccioli, Saggese, A., Senatore, F. (Eds.), La Battaglia nel Rinascimento Meridionale: Moduli Narrativi tra Parole e Immagini. Viella, Roma, pp. 189–202.
- Celant, A., 2011. Nota sull'analisi archeobotanica di macroresti vegetali (Scavo 2002). In: Cicirelli, C., Albore Livadie, C. (Eds.), *L'abitato Protostorico di Poggiomarino. Località Longola Campagne di Scavo 2000–2004.* L'Erma di Bretschneider, Roma, pp. 191–197.
- Cicirelli, C., Albore Livadie, C. (Eds.), 2011. L'abitato Protostorico di Poggiomarino Località Longola Campagne di Scavo 2000–2004. l'Erma di Bretschneider, Roma, 480 pp.
- Cicirelli, C., Di Maio, G., 2009. Insediamenti perifluviali pre-protostorici e ricostruzioni del paesaggio archeologico della piana del Sarno: nota preliminare. Rivista di Studi Pompeiani 20, 121–128.
- Cilliers, L., Retief, F.P., 2009. Horticulture in antiquity, with emphasis on the Graeco-Roman era. Akroterion 54, 1–10. https://doi.org/10.7445/54-0-23.
- Cinque, A., 1991. La trasgressione Versiliana nella Piana del Sarno (Campania). Geografia Fisica e Dinamica Quaternaria 14, 63–71.
- Cinque, A., Russo, F., 1986. La linea di costa del 79 d.C. fra Oplonti e Stabiae nel quadro della evoluzione olocenica della piana del Sarno (Campania). Bollettino Società Geologica Italiana 105, 111–121.
- Cinque, A., Alinaghi, H.H., Laureti, L., Russo, F., 1987. Osservazioni preliminari sull'evoluzione geomorfologia della Piana del Sarno (Campania, Appenino Meridionale). Geografia Fisica e Dinamica Quaternaria 10, 161–174.
- Cordella, F., 1994. Il Castello di Sarno: note per una lettura cronologica delle fortificazioni. In: Mazzocchella, A., Rota, L., de Spagnolis Conticello, M., Andria, R.D., Iannelli, M.A., Cordella, F., Municipality of Sarno

- Archaeological Museum, Valle del Sarno. *Guida al Territorio del Sarno: Tracce Storiche, Archeologiche e Mitiche.* Comune di Sarno, Sarno, pp. 41–46.
- d'Agostino, B., 2010–2011. Tombe della prima età del Ferro a San Marzano sul Sarno. *Annali di Archeologia e Storia Antica* 17–18, 27–61.
- d'Ambrosio, A., 1988a. Attività archeologica a Striano nel 1987. Rivista di Studi Pompeiani 2, 217–219.
- d'Ambrosio, A., 1988b. Tre sepolture protostoriche da Striano. Rivista di Studi Pompeiani 2, 87–98.
- d'Ambrosio, A., 1990. Ricerca archeologica a Striano: la campagna di scavo in via Poggiomarino. Rivista di Studi Pompeiani 4, 8–44.
- d'Ambrosio, A., 1991. Comune di Striano. Necropoli in via Garibaldi. *Rivista di Studi Pompeiani* 5, 214–217.
- d'Ambrosio, A., 1993. La ricerca archeologica a Striano: lo scavo in via De Pace. Rivista di Studi Pompeiani 6, 105–136.
- d'Ambrosio, A., 1999. Ricerca archeologica a Striano: la campagna di scavo in "Orto delle Fabbriche". *Rivista di Studi Pompeiani* 10, 141–166.
- d'Ambrosio, A., 2003. La ricerca archeologica a Striano: la campagna di scavo in via Palma (propr. Lombardi) 1993–1994. Rivista di Studi Pompeiani 14, 85–139.
- d'Ambrosio, A., 2005. La ricerca archeologica a Striano: lo scavo in via Traversa Serafino proprietà Pellegrino. *Rivista di Studi Pompeiani* 16, 111–152
- d'Ambrosio, A., Di Maio, G., Scala, C., 2009. La Necropoli Protostorica di Striano. Gli Scavi dal 1983 al 1994. Quaderni di studi Pompeiani III, Associazione Internazionale Amici di Pompei, Roma.
- D'Angelo, S., 2004. La Sarno Protourbana e Perifluviale dei Sarrasti. Edisud, Salerno, Italia.
- D'Anna, R.A., Pacciarelli, M., Rota, L., 2011. Una tomba di alto rango dell'VIII sec. da S. Marzano sul Sarno. In: Paoletti, O., Bettini, M.C. (Eds.), Gli Etruschi e la Campania Settentrionale. Fabrizio Serra Editore, Roma, pp. 591–601.
- De Feo, G., Napoli, R.M.A., 2007. Historical development of the Augustan Aqueduct in southern Italy: twenty centuries of works from Serino to Naples. *Water Science & Technology: Water Supply* 7, 131–138.
- **Del Greco, O., Garbarino, E., Oggeri, C.,** 2004. A multidisciplinary approach for the evaluation of the "Bottegone" subsidence (Grosseto, Italy). *Environmental Geology* **53**, 1037–1044.
- Delle Donne, M., 2011. Indagini carpologiche: campionamento, trattamento dei campioni e risultati preliminari (Scavi 2004). In: Cicirelli, C., Albore Livadie, C. (Eds.), L'abitato Protostorico di Poggiomarino Località Longola Campagne di Scavo 2000–2004. l'Erma di Bretschneider, Roma, pp. 198–201.
- **De Simone, G. F., Perrotta, A., Scarpati C.**, 2011. L'eruzione del 472 d.C. ed il suo impatto su alcuni siti alle falde del Vesuvio. *Rivista di Studi Pompeiani* **22**, 61–71.
- de Spagnolis Conticello, M., 1994. Testimonianze archeologiche in Sarno. In:
 Mazzocchella, A., Rota, L., de Spagnolis Conticello, M., Andria, R.D.,
 Iannelli, M.A., Cordella, F., Municipality of Sarno Archaeological
 Museum, Valle del Sarno. Guida al Territorio del Sarno: Tracce Storiche,
 Archeologiche e Mitiche. Comune di Sarno, Sarno, pp. 15–23.
- de Vita, S., Orsi, G., Civetta, L., Carandente, A., D'Antonio, M., Deino, di Cesare, T., et al., 1999. The Agnano–Monte Spina eruption (4,100 years BP) in the restless Campi Flegrei caldera (Italy). Journal of Volcanology and Geothermal Research 91, 269–301.
- Di Donato, V., Esposito, P., Russo-Ermolli, E., Scarano, A., Cheddadi, R., 2008. Coupled atmospheric and marine palaeoclimatic reconstruction for the last 35 ka in the Sele Plain–Gulf of Salerno area (southern Italy). *Quaternary International* 190, 146–157.
- Di Donato, V., Esposito, P., Garilli, V., Naimo, D., Buccheri, G., Caffau, M., Ciampo, G., Greco, A., Stanzione, D., 2009. Surface-bottom relationships in the Gulf of Salerno (Tyrrhenian Sea) over the last 34 kyr: compositional data analysis of palaeontological proxies and geochemical evidence. *Geobios* 42, 561–579.
- Di Lorenzo, H., Di Vito, M.A., Talamo, Bishop, J., Castaldo, N., de Vita, S., Nave, R., Pacciarelli, M., 2013. The impact of the Pomici di Avellino Plinian eruption of Vesuvius on Early and Middle Bronze Age human settlement in Campania (Southern Italy). In: Meller, H., Bertemes, F.,

Bork, H.R., Risch, R. (Eds.), 1600 – Cultural Change in the Shadow of the Thera-Eruption? Tagungen des Landesmuseums für Vorgeschichte, Halle (Saale), Germany, pp. 253–265.

- Di Lorenzo, H., Aucelli, P., Corrado, G., De Iorio, M., Schiattarella, M., Russo Ermolli, E., 2021. Environmental evolution and anthropogenic forcing in the Garigliano coastal plain (Italy) during the Holocene. *The Holocene* 31, 1089–1099.
- Di Lorenzo H., Di Donato V., Molisso F., Lubritto, C., Russo Ermolli, E., 2023. A high-resolution record of landscape changes and land use over the last 5000 years in western Calabria (S. Eufemia Gulf, southern Tyrrhenian Sea, Italy). The Holocene 33, 1045–1059. https://doi.org/10.1177/09596836231176487.
- Di Maio, G., Balassone, G., Bellini, C., Boni, M., Ciampo, G., Ciattini, F., Di Donato, V., et al., 2011. Geoarcheologia e ricostruzione del paesaggio archeologico. In: Cicirelli, C., Albore Livadie, C. (Eds.), L'abitato Protostorico di Poggiomarino Località Longola Campagne di Scavo 2000–2004. l'Erma di Bretschneider, Roma, pp. 26–44.
- Dimbleby, G.W., Grüger, E., 2002. Pollen analysis of soil samples from the A.D. 79 level: Pompeii, Oplontis and Boscoreale. In: Jashemski, W.F., Meyer, F.G. (Eds.), *The Natural History of Pompeii*. Cambridge University Press, Cambridge, NY, pp. 181–216.
- Di Rita, F., Magri, D., 2019. The 4.2 ka event in the vegetation record of the central Mediterranean. *Climates of the Past* 15, 237–251.
- Di Rita, F., Lirer, F., Bonomo, S., Cascella, A., Ferraro, L., Florindo, F., Insinga, D.D., et al., 2018. Late Holocene forest dynamics in the Gulf of Gaeta (central Mediterranean) in relation to NAO variability and human impact. Quaternary Science Reviews 179, 137–152.
- Di Vito, M.A., Castaldo, N., de Vita, S., Bishop, J., Vecchio, G., 2013. Human colonization and volcanic activity in the eastern Campania Plain (Italy) between the Eneolithic and Late Roman periods. *Quaternary International* 303, 132–141.
- Di Vito, M., Zanella, E., Gurioli, L., Lanza, R., Sulpizio, R., Bishop, J., Tema, E., Boenzi, G., Laforgia, E., 2009. The Afragola settlement near Vesuvius, Italy: the destruction and abandonment of a Bronze Age village revealed by archaeology, volcanology and rock-magnetism. Earth and Planetary Science Letters 277, 408–421. https://doi.org/10.1016/j.epsl.2008. 11.006.
- Di Vito, M.A., de Vita, S. (Eds.), 2013. Compendio delle Lezioni, Scuola Estiva Aiqua 2013. L'impatto delle Eruzioni Vulcaniche sul Paesaggio, sull'ambiente e Sugli Insediamenti Umani Approcci Multidisciplinari di Tipo Geologico, Archeologico e Biologico. Miscellanea INGV, Centro Editoriale Nazionale INGV, Napoli.
- Di Vito, M.A., Calcaterra, D., Petrosino, P., Zanchetta, G., de Vita, S., Marotta, E., Cesarano, M., De Simone, A., Sansivero, F., Rucco, I., 2019a. Landslides, volcanism and volcano-tectonics: the fragility of the Neapolitan territory. Cities on Volcanoes 10 Meeting Napoli 2018. Geological Field Trips & Maps 11, 1-53. https://doi.org/10.3301/GFT.2019.01.
- Di Vito, M.A., Talamo, P., de Vita, S., Rucco, I., Zanchetta, G., Cesarano, M., 2019b. Dynamics and effects of the Vesuvius Pomici di Avellino Plinian eruption and related phenomena on the Bronze Age landscape of Campania region (southern Italy). *Quaternary International* 499(B), 231–244.
- Di Vito, M.A., Rucco, I., de Vita, S., Doronzo, D.M., Bisson, M., Vitturi, M.de'M., Rosi, M., et al., 2024. Lahar events in the last 2000 years from Vesuvius eruptions Part 1: distribution and impact on densely inhabited territory estimated from field data analysis. Solid Earth 15, 405–436. https://doi.org/10.5194/se-15-405-2024.
- Doronzo, D.M., Di Vito, M.A., Arienzo, I., Bini, M., Calusi, B., Cerminara, M., Corradini, S., et al., 2022. The 79 CE eruption of Vesuvius: a lesson from the past and the need of a multidisciplinary approach for developments in volcanology. Earth-Science Reviews 231, 104072. https://doi.org/10.1016/j.earscirev.2022.104072.
- Dumont, H.J., (Ed.), 1995. Guides to the Identification of the Microinvertebrates of the Continental Waters of the World. SPB Academic Publishing, The Hague, The Netherlands, 248 pp.
- Favre, E., Escarguel, G., Suc, J.P., Vidal, G., Thévenod, L., 2008. A contribution to deciphering the meaning of AP/NAP with respect to vegetation cover. Review of Palaeobotany and Palynology 148, 13–35. https://doi.org/10.1016/j.revpalbo.2007.08.003.

- Filocamo, F., Carlut, J., Dessales, H., Burckel, P., Borensztajn, S., 2018. Roman builders facing the risk of disaster: coupling archaeological and geochemical analyses on a section of the 'Aqua Augusta' (the Roman Serino aqueduct, southern Italy). *Archaeometry* **60**, 915–932.
- Franco, A., 2016. Il Sarno e i suoi borghi nelle mappe aragonesi. In: Vitolo, G. (Ed.), La Rappresentazione dello Spazio nel Mezzogiorno Aragonese. Le Carte del Principato Citra. Laveglia & Carlone, Battipaglia, Italia, pp. 347–382
- Giaccio, B., Hajdas, I., Isaia, R., Deino, A., Nomade, S., 2017. High-precision ¹⁴C dating and ⁴⁰Ar/³⁹Ar dating of the Campanian Ignimbrite (Y-5) reconciles the time-scales of climatic–cultural processes at 40 ka. *Scientific Reports* 7, 45940. https://doi.org/10.1038/srep45940.
- Greco, G., Mermati, F., 2006. Pithecusa, Cuma e la valle del Sarno. Intorno ad un corredo funerario dalla necropoli di San Marzano sul Sarno. In: Herring, E., Lemos, I., Lo Schiavo, F., Vagnetti, L., Whitehouse, R., Wilkins, J. (Eds.), Across Frontiers: Etruscans, Greeks, Phoenicians & Cypriots. Accordia Research Institute, University of London, London, pp. 179–214.
- Grimm, E.C., 2004. Tilia graph v. 2.0.2. Illinois State Museum, Research and Collections Center, Springfield, Illinois.
- Grüger, E., Thulin, B., 1998. First results of biostratigraphical investigations of Lago d'Averno near Naples relating to the period 800 BC–800 AD. Quaternary International 47–48, 35–40. https://doi.org/10.1016/S1040-6182(97)00068-2.
- Guarino, P.M., Nisio, S., 2010. Il contributo della ricerca storico-archivistica nello studio dei sinkhole della piana del F. Sarno (Campania, Italia). Atti 2° Workshop Internazionale ISPRA – Servizio Geologico d'Italia. I sinkholes. Gli Sprofondamenti Catastrofici nell'ambiente Naturale ed in quello Antropizzato. Roma, 3–4 Dicembre 2009, pp. 85–96.
- Gutiérrez, F., Parise, M., De Waele, J., Jourde, H., 2014. A review on natural and human induced geohazards and impacts in karst. *Earth Science Review* 138, 61–88. https://doi.org/10.1016/j.earscirev.2014.08.002.
- Guzzo, P.G., 2003. Un'antica polemica nella ricerca protostorica sulla valle del Sarno. La Parola del Passato 58, 139–168.
- Guzzo, P.G., 2007. Pompei. Storia e Paesaggi della Città Antica. Mondadori Electa, Milano.
- Iannelli, M.A., 1994. Agro Sarnese: evidenze archeologiche medievali. In: Mazzocchella, A., Rota, L., de Spagnolis Conticello, M., Andria, R.D., Iannelli, M.A., Cordella, F., Municipality of Sarno Archaeological Museum, Valle del Sarno. Guida al Territorio del Sarno: Tracce Storiche, Archeologiche e Mitiche. Comune di Sarno, Sarno, pp. 29–40.
- Insinga, D.D., Petrosino, P., Alberico, I., de Lange, G.J., Lubritto, C., Molisso, F., Sacchi, M., Sulpizio, R., Wu, J., Lirer, F., 2020. The Late Holocene tephra record of the central Mediterranean Sea: mapping occurrences and new potential isochrons for the 4.4–2.0 ka time interval. *Journal of Quaternary Science* 35, 213–231.
- Iovino, F., 2007. Analisi dell'uso del suolo e linee operative di gestione forestale sostenibile per mitigare la vulnerabilità del territorio di Pizzo d'Alvano (Campania). Quaderni del Camilab 2, Università della Calabria, 60 pp.
- Iovino, F., Menguzzato, G., 1991. Inquadramento fitoclimatico della Campania. CNR IEIF (Consiglio Nazionale delle Ricerche Institute of Forest Ecology and Hydrology) Cosenza, Pubblicazione 6, 1–93.
- Jashemski, W.F., Meyer, F.G. (Eds.), 2002. The Natural History of Pompeii. Cambridge University Press, Cambridge, UK.
- Kaniewski, D., Marriner, N., Cheddadi, R., Guiot, J., Van Campo, E., 2018.
 The 4.2 ka BP event in the Levant. Climate of the Past 14, 1529–1542.
 https://doi.org/10.5194/cp-14-1529-2018.
- Karabin, A., 1985. Pelagic zooplankton (Rotatoria + Crustacea) variation in the process of lake eutrophication. I Structural quantitative features. Ekologia Polska 33, 567–616.
- Laudonia, T., 2019. San Marzano (Campania): considerazioni preliminari su un nuovo nucleo di sepolture. In: Cipriani, M., Greco, E., Pontrandolfo, A., Scafuro, M. (Eds.), Dialoghi sull'Archeologia della Magna Grecia e del Mediterraneo. Pandemos, Paestum, Italia, pp. 717–724.
- Le Maitre, R.W. (Ed.), 2005. Igneous rocks. A Classification and Glossary of Terms. Recommendations of the International Union of Geological Sciences Subcommission on the Systematics of Igneous Rocks. Cambridge University Press, Cambridge, UK.

- Libertini, G., Miccio, B., Leone, N., De Feo, G., 2017. L'acquedotto augusteo del Serino nel contesto del sistema viario e delle centuriazioni del territorio attraversato e delle civitates servite. *Rassegna Storica dei Comuni* 31, 9–24.
- Lirer, L., Petrosino, P., Alberico, I., Postiglione, I., 2001. Long-term volcanic hazard forecasts based on Somma-Vesuvio past eruptive activity. *Bulletin of Volcanology* 63, 45–60. https://doi.org/10.1007/s004450000121.
- Longo, F., 2010a. San Marzano. In: Longo, F. (Ed.), Bibliografia Topografica della Colonizzazione Greca in Italia e nelle isole Tirreniche, XVIII. Siti San Cesario sul Panaro – Siccomonte, Collections du Centre Jean Bérard, Pisa-Roma-Napoli, Italia, pp. 71–79.
- Longo, F., 2010b. San Valentino di Torio. In: Longo, F. (Ed.), Bibliografia Topografica della Colonizzazione Greca in Italia e nelle isole Tirreniche, XVIII. Siti San Cesario sul Panaro – Siccomonte, Collections du Centre Jean Bérard, Pisa-Roma-Napoli, Italia, pp. 141-148.
- Longo, F., 2010c. Sarno. In: Longo, F. (Ed.), Bibliografia Topografica della Colonizzazione Greca in Italia e nelle isole Tirreniche, XVIII. Siti San Cesario sul Panaro – Siccomonte, Collections du Centre Jean Bérard, Pisa-Roma-Napoli, pp. 362–372.
- Lowe, D.J., 2011. Tephrochronology and its application: a review. Quaternary Geochronology 6, 107–153.
- Mariotti Lippi, M., 2000. The garden of the "Casa delle nozze di Ercole ed Ebe" in Pompeii (Italy): palynological investigations. *Plant Biosystems* 134, 205–211.
- Mariotti Lippi, M., Bellini, C., 2006. Unusual palynological evidence from gardens and crop fields of ancient Pompeii (Italy). In: Morel, J.P., Tresseras, J., Matamala, J.C. (Eds.), *The Archaeology of Crop Fields and Gardens*. Edipuglia, Bari, Italy, pp. 153–159.
- Marzocchella, A., 1986. L'età preistorica a Sarno. Le testimonianze archeologiche di Foce e San Giovanni. In: Tazieff, H., Vallet, G. (Eds.), *Tremblements de Terre, Éruptions Volcaniques et vie des Hommes dans la Campanie Antique*. Collections du Centre Jean Bérard, Napoli, pp. 35–53.
- Marzocchella, A., 1994. Sarno in età Preistorica. In: Mazzocchella, A., Rota, L., de Spagnolis Conticello, M., Andria, R.D., Iannelli, M.A., Cordella, F., Municipality of Sarno Archaeological Museum, Valle del Sarno. Guida al Territorio del Sarno: Tracce Storiche, Archeologiche e Mitiche. Comune di Sarno, Sarno, pp. 9–10.
- Marzocchella, A., Calderoni, G., Nisbet, R., 1999. Sarno e Frattaminore: evidenze dagli abitati. In: Albore Livadie, C. (Ed.), *L'eruzione Vesuviana delle* "Pomici di Avellino" e la facies di Palma Campania (Bronzo Antico). Edipugia, Bari, Italia, pp. 157–198.
- Mayewski, P.A., Rohling, E.E., Stager, J.C., Karlénd, W., Maascha, K.A., Meekere, L.D., Meyersona, E.A., et al., 2004. Holocene climate variability. Quaternary Research 62, 243–255.
- Nava, M.L., Giampaola, D., Laforgia, E., Boenzi, G., 2007. Fra il Clanis e il Sebeto: Nuovi dati sull'occupazione della Piana Campana tra il Neolitico e l'età del Bronzo. Strategie di Insediamento fra Lazio e Campania in età Preistorica e Protostorica. Atti XL Riunione Scientifica dell'Istituto Italiano di Preistoria e Protostoria, Strategie di Insediamento fra Lazio e Campania in età Preistorica e Protostorica, Istituto Italiano di Preistoria e Protostoria, Firenze, Italia, pp. 101–126.
- Nicosia, C., Bonetto, J., Furlan, G., Musazzi, S., 2019. The pre-79 CE alluvial environment south of Pompeii's city walls. *Geoarchaeology* 34, 727–744. https://doi.org/10.1002/gea.21737.
- Pappalardo, L., Buono, G., Fanara, S., Petrosino, P., 2018. Combining textural and geochemical investigations to explore the dynamics of magma ascent during Plinian eruptions: a Somma–Vesuvius volcano (Italy) case study. Contributions to Mineralogy and Petrology 173, 61. https://doi.org/10.1007/s00410-018-1486-x.
- Passariello, I., Albore Livadie, C., Talamo, P., Lubritto, C., D'Onofrio, A., Terrasi, F., 2009. ¹⁴C chronology of the Avellino Pumices eruption and timing of human reoccupation of the devastated region. *Radiocarbon* 51, 803–816.
- Passigli, S., 1999. Contratti agrari e paesaggio vegetale nel Lazio meridionale (secoli XIII–XV). In: Cortonesi, A., Giammaria, G. (Eds.), Terra e Lavoro nel Lazio Meridionale. Editori Laterza, Roma–Bari, Italia, pp. 115–145.
- Pescatore, T., Senatore, M.R., Capretto, G., Lerro, G., Patricelli, G., 1999. Ricostruzione paleogeografica delle aree circostanti l'antica Città di Pompei (Campania, Italia) al tempo dell'eruzione del Vesuvio del 79 d.C. Bollettino Società Geologica Italiana 118, 243–254.

- Petrosino, P., Rolandi, G., Bellucci, F., 2009. The Longola site (Sarno Plain, southern Italy): anthropic settlement in a fluvial environment from the Middle Bronze Age. 13th Congress RCMNS (Regional Committee on Mediterranean Neogene Stratigraphy), Naples, 2–6 September 2009.
- Reimer, P.J., Bard, E., Bayliss, A., Beck, J.W., Blackwell, P.G., Bronk Ramsey, C., Buck, C.E., et al., 2013. IntCal13 and Marine13 radiocarbon age calibration curves 0–50000 years cal BP. Radiocarbon 55, 1869–1887. https://doi.org/10.2458/azu_js_rc.55.16947.
- Rolandi, G., Petrosino, P., McGeehin, J., 1998. The interplinian activity at Somma-Vesuvius in the last 3500 years. *Journal of Volcanology and Geothermal Research* 82, 19–52.
- Rota, L., 1994. La valle del Sarno in età preromana. In: Mazzocchella, A., Rota, L., de Spagnolis Conticello, M., Andria, R.D., Iannelli, M.A., Cordella, F., Municipality of Sarno Archaeological Museum, Valle del Sarno. Guida al Territorio del Sarno: Tracce Storiche, Archeologiche e Mitiche. Comune di Sarno, Sarno, pp. 11–14.
- Ruffo, F., 2012. Pompei, Nola, Nuceria: assetti agrari tra la tarda età repubblicana e la prima età imperiale. Documentazione archeologica e questioni di metodo. Annali Università degli Studi Suor Orsola Benincasa 2011–2012 I, 53–126
- Russo Ermolli, E., Di Pasquale, L., Di Pasquale, G., 2011. Le analisi polliniche nel sito di Pontecagnano. In: Pellegrino, C., Rossi, A. (Eds.), Pontecagnano I. I.1. Città e Campagna nell'Agro Picentino (Gli Scavi dell'autostrada 2001–2006). Edizioni Luì, Chiusi, Italia, pp. 250–254.
- Russo Ermolli E., Romano P., Ruello M.R., Barone Lumaga, M.R., 2014.

 The natural and cultural landscape of Naples (southern Italy) during the Graeco-Roman and Late Antique periods. *Journal of Archaeological Science* 42, 399–411. https://doi.org/10.1016/j.jas.2013.11.018.
- Santacroce, R., Cioni, R., Marianelli, P., Sbrana, A., Sulpizio, R., Zanchetta, G., Donahue, D.J., Joron, J.L., 2008. Age and whole rock-glass compositions of proximal pyroclastics from the major explosive eruptions of Somma-Vesuvius: a review as a tool for distal tephrostratigraphy. *Journal of Volcanology and Geothermal Research* 177, 1–18.
- Santangelo, N., Romano, P., Ascione, A., Russo Ermolli, E., 2017.
 Quaternary evolution of the southern Apennines coastal plains: a review. *Geologica Carpathica* 68, 43–56. https://doi.org/10.1515/geoca-2017-0004.
- Santo, A., Santangelo, N., De Falco, M., Forte, G., Valente, E., 2019. Cover collapse sinkhole over a deep buried carbonated bedrock: the case study of Fossa San Vito (Sarno southern Italy). *Geomorphology* 345, 106838. https://doi.org/10.1016/j.geomorph.2019.106838.
- Savino, E. (Ed.), 2005. Campania Tardoantica (284–604 D.C.). Edipuglia, Bari, Italia.
- Schweingruber, F.H., 1978. Microscopic Wood Anatomy. Structural Variability of Stems and Twigs in Recent and Fossil Woods from Central Europe. Swiss Federal Institute of Forestry Research, Birmensdorf, Switzerland, 228 pp.
- Seiler, F., 2008. Rekonstruktion der antiken Kulturlandschaften des Sarno-Beckens. Ein multidisziplinäres Kooperationsprojekt mit Partnern aus Naturwissenschaft und Altertumswissenschaften in Deutschland, Italien und England. In: Guzzo, P.G., Guidobaldi M.P. (Eds.), Nuove Ricerche Archeologiche nell'area Vesuviana (Scavi 2003–2006). L'Erma di Bretschneider, Roma, pp. 485–490.
- Seiler, F., Kastenmeier, P., Vogel, S., 2009. Nuove ricerche nella Piana del Sarno verso la ricostruzione dei paleo-paesaggi. Sunto delle attività di ricerca dell'Istituto Archeologico Germanico di Berlino nel 2008. *Rivista di Studi Pompeiani* 20, 166–168.
- Seiler, F., Märker, M., Kastenmeier, P., Vogel, S., Esposito, D., Heussner, U., Boni, M., Balassone, G., Di Maio, G., Joachimski, M., 2011. Interdisciplinary approach on the reconstruction of the ancient cultural landscape of the Sarno River Plain before the eruption of Somma-Vesuvius A.D. 79. In: Bork, H.R., Meller, H., Gerlach, R. (Eds.), Umweltarchäologie Naturkatastrophen und Umweltwandel im Archäologischen Befund. Tagungen des Landesmuseums für Vorgeschichte, Halle (Saale), Germany, pp. 145–154.
- Seth, R., McConnell, J., Di Rita, F., Michelangeli, F., Magri, D., Sadori, L., Masi, A., et al., 2023. An environmental and climate history of the Roman expansion in Italy. The Journal of Interdisciplinary History 54, 1–41.

- Sevink, J., De Neef, W., Di Vito, M.A., Arienzo, I., Attema, P.A.J., van Loon, E.E., Ullrich, B., den Haan, M., Ippolito, F., Noorda, N., 2020. A multidisciplinary study of an exceptional prehistoric waste dump in the mountainous inland of Calabria (Italy): implications for reconstructions of prehistoric land use and vegetation in southern Italy. *The Holocene* 30, 1310–1331. https://doi.org/10.1177/0959683620919974.
- Sigurdsson, H., Carey, S., Cornell, W., Pescatore, T., 1985. The eruption of Vesuvius in A.D. 79. National Geographic Research 1, 332–387.
- Smith, V.C., Isaia, R., Pearce, N.J.G., 2011. Tephrostratigraphy and glass compositions of post-15 kyr Campi Flegrei eruptions: implications for eruption history and chronostratigraphic markers. *Quaternary Science Reviews* 30, 3638–3660.
- Soricelli, G., 1997. La Regione Vesuviana dopo l'eruzione del 79 D.C. Athenaeum 85, New Press, Pavia, Italia, pp. 139–154.
- Soricelli, G., 2002. Divisioni agrarie romane e occupazione del territorio nella piana nocerino-sarnese. In: Franciosi, G. (Ed.), Ager Campanus. Jovene Editore, Napoli, pp. 123–129.
- Squatriti, P., 2013. Chestnuts in early medieval Campania. In: Squatriti, P., Landscape and Change in Early Medieval Italy: Chestnuts, Economy, and Culture. Cambridge University Press, Cambridge, pp. 130–163.2
- Sudzuki, M., Watanabe, K., Suzuki, K., Narita, K., 1983. Occurrence of Rotifera in the field under natural and intentionally-changed conditions. *Hydrobiologia* 104, 341–347. https://doi.org/10.1007/BF00045988.
- Sulpizio, R., Mele, D., Dellino, P., La Volpe, L., 2005. A complex, subpliniantype eruption from low-viscosity, phonolitic to tephri-phonolitic: the AD 472 (Pollena) eruption of Somma–Vesuvius, Italy. *Bulletin of Volcanology* 67, 743–767.
- Sulpizio, R., Zanchetta, G., Demi, F., Di Vito, M.A., Pareschi, M.T.,
 Santacroce, R., 2006. The Holocene syneruptive volcaniclastic debris flows in the Vesuvian area: geological data as a guide for hazard assessment.
 In: Siebe, C., MacíasGerardo, J.L., Aguirre-Díaz, J. (Eds.),
 Neogene-Quaternary Continental Margin Volcanism: A Perspective from México. Geological Society of America Special Papers 402, 217–235.
- Tomlinson, E.L., Arienzo, I., Civetta, L., Wulf, S., Smith, V.C., Hardiman, M., Lane, C.S., et al., 2012. Geochemistry of the Phlegraean Fields (Italy) proximal sources for major Mediterranean tephras: implications for the dispersal of Plinian and co-ignimbritic components of explosive eruptions. *Geochimica et Cosmochimica Acta* 93, 102–128.
- Totaro, F., Insinga, D.D., Lirer, F., Margaritelli, G., Català i Caparrós, A., de la Fuente, M., Petrosino, P., 2022. The Late Pleistocene to Holocene

- tephra record of ND14Q site (southern Adriatic Sea): traceability and preservation of Neapolitan explosive products in the marine realm. *Journal of Volcanology and Geothermal Research* **423**, 107461. https://doi.org/10.1016/j.jvolgeores.2021.107461.
- Valente, E., Ascione, A., Santangelo, Santo, A., 2019. Late Quaternary geomorphological evolution and evidence of post-Campania Ignimbrite (40 ka) fault activity in the inner sector of the Sarno Plain (Southern Apennines, Italy). Alpine and Mediterranean Quaternary 32, 185–197.
- Van Geel, B., 2001. Chapter 6: non-pollen palynomorphs. In: Smol, J.P., Birks, H.J.B., Last, W.M. (Eds.), Tracking Environmental Change Using Lake Sediments. Volume 3: Terrestrial, Algal, and Siliceous Indicators. Kluwer Academic Publishers, Dordrecht, The Netherlands, pp. 1–17.
- Vennari, C., Parise, M., 2022. A chronological database about natural and anthropogenic sinkholes in Italy. *Geosciences* 12, 200. https://doi.org/10. 3390/geosciences12050200.
- Vignola, C., Bonetto, J., Furlan, G., Mazza, M., Nicosia, C., Russo Ermolli, E., Sadori, L., 2022. At the origins of Pompeii: the plant landscape of the Sarno River floodplain from the 1st millennium B.C. to the A.D. 79 eruption. Vegetation History and Archaeobotany 31, 171–186. https://doi.org/10.1007/s00334-021-00847-w.
- Visone, M.R., 2004. Considerazioni sull'antico corso del Fiume. Rivista di Studi Pompeiani 15, 220–228.
- Vitolo, G., 1989. Il castagno nell'economia della Campania Medievale. Rassegna Storica Salernitana 12, 21–34.
- Vitolo, G. (Ed.), 2016. La Rappresentazione dello Spazio nel Mezzogiorno Aragonese. Le Carte Del Principato Citra. Laveglia & Carlone, Battipaglia, Italia
- Vogel, S., Esposito, D., Seiler, F., Märker, M., 2012. Analysing the rural landscape around Pompeii before the eruption of Somma-Vesuvius in AD 79. eTopoi – The Journal for Ancient Studies, Special Volume 3, 377-382.
- Vogel, S., Märker, M., Esposito, D., Seiler, F., 2016a. The ancient rural settlement structure in the hinterland of Pompeii inferred from spatial analysis and predictive modeling of Villae Rusticae. *Geoarchaeology* 31, 121–139.
- Vogel, S., Märker, M., Rellini, I., Hoelzmann, P., Wulf, S., Robinson, M., Steinhübel, L., et al., 2016b. From a stratigraphic sequence to a landscape evolution model: late Pleistocene and Holocene volcanism, soil formation and land use in the shade of Mount Vesuvius (Italy). Quaternary International 394, 155–179.